## City of Newton **Zoning & Planning Committee**

## Newtonville **Draft Village Center District Maps**

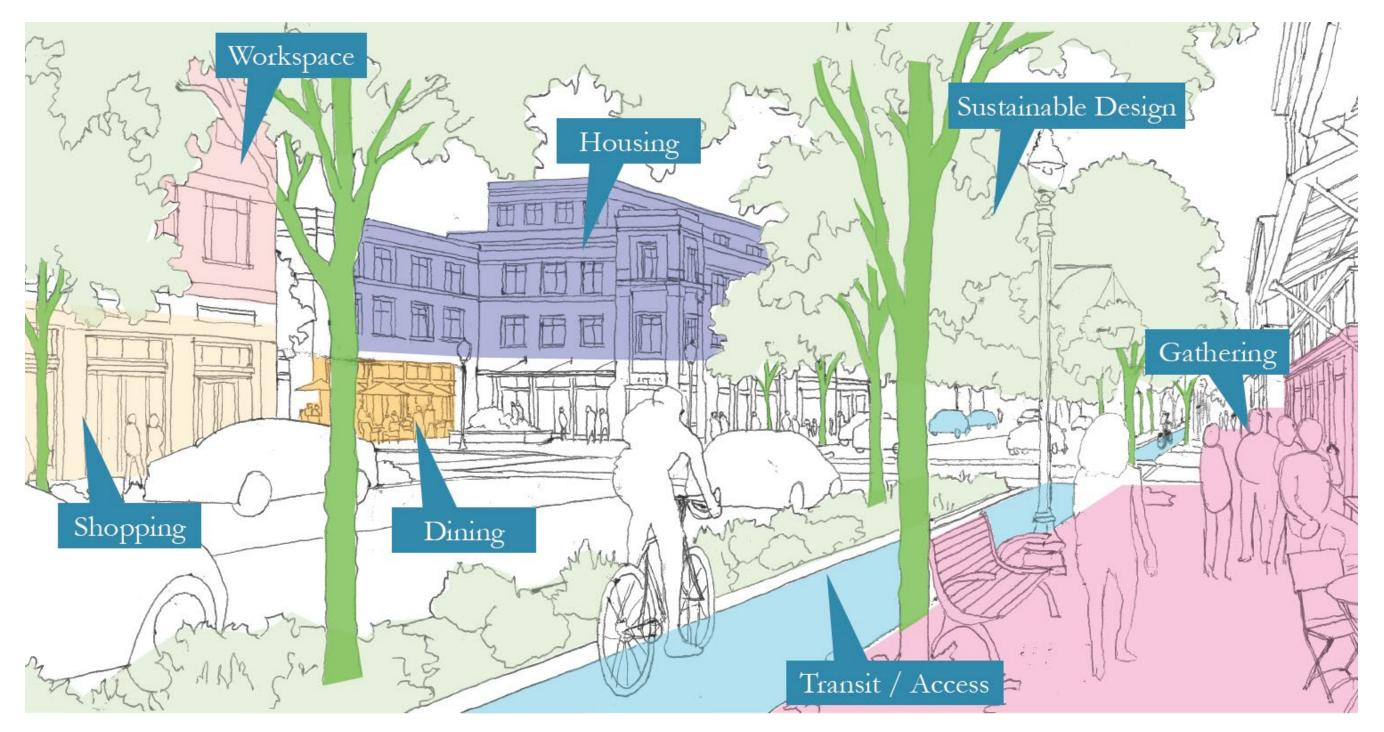
**Public Info Session** 

December 8, 2022

### Zoning Redesign

Build Upon Existing Successes and Strengths

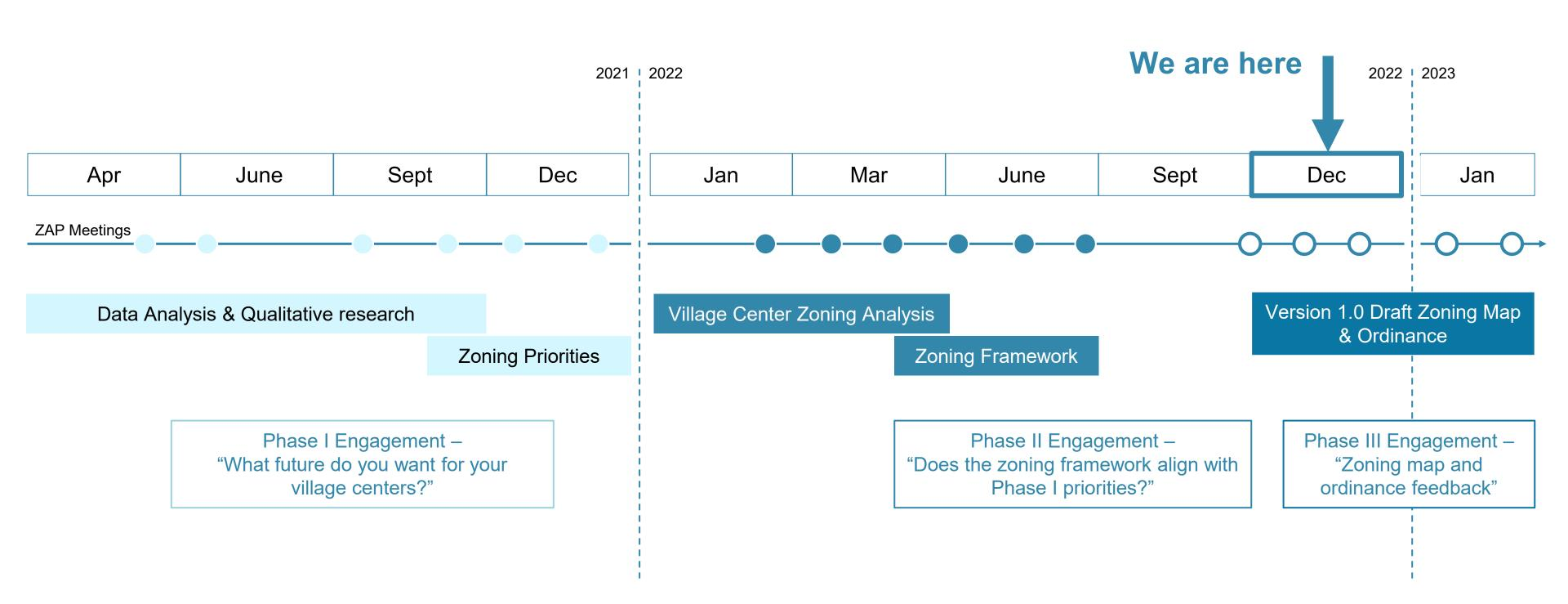
## Active and Vibrant Village Centers



Right now, the Newton City Council is considering a set of proposed zoning changes for Newton's village center commercial districts, a set of rules that determines what can be built (the zoning ordinance) and where (the zoning map).

Newton has a strong foundation of diverse and dynamic village centers. However, the current zoning one-size-fitsall format does not recognize this. These draft village center zoning district maps, version 1.0, build upon the successes and uniqueness of each village center, while also guiding development that addresses our current and future needs.

## Building Upon A Multi-Year Effort



**Zoning Approach** 

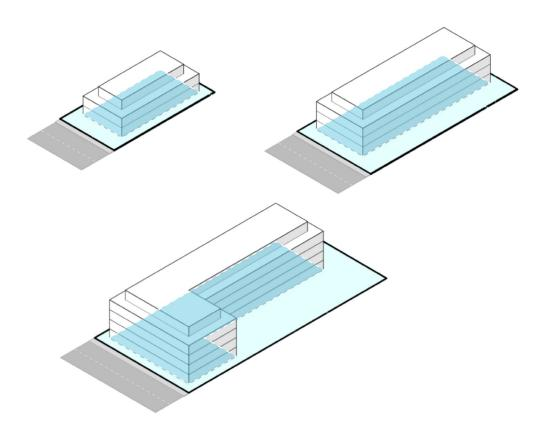
Regulating Urban Form with Three Principal Mechanisms

## Building Footprint

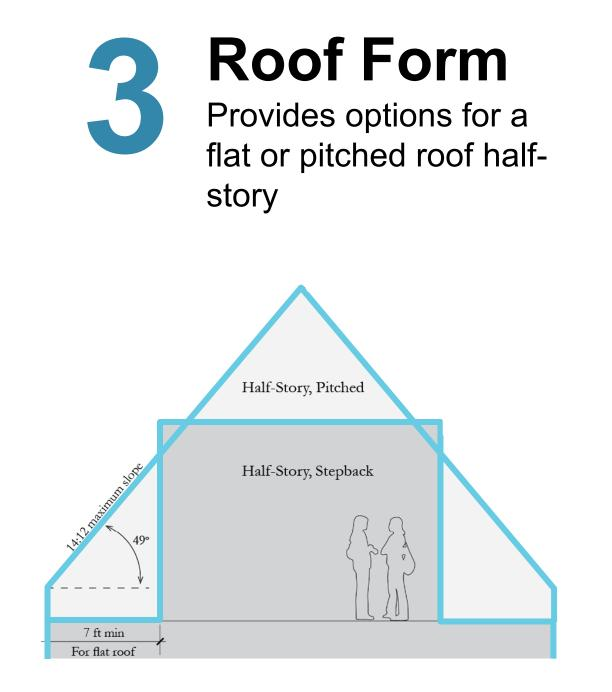
Sets the maximum area per story



Sets the maximum height in stories/feet







**Zoning Approach** 

## Village Center District Buildings

Village Center 1 (VC1) 2.5 Stories 49 Feet tall, max. 5,000 SF, max. footprint Residential Primary Use





Village Center 2 (VC2) 3.5 Stories 62 Feet tall, max. 10,000 SF, max. footprint Mixed-Use Primary Use





**Existing Develpment** 

Zoning Redesign - Village Centers

#### Village Center 3 (VC3)

4.5 Stories
75 Feet tall, max.
15,000 SF, max. footprint
Mixed-Use Primary Use





Maps Originally Released: October 24, 2022

Zoning Approach

## Additional Controls Further Guide New Development

#### Large Project Review

#### Height Impact Reduction



- Site plan review for projects on sites larger than 20,000 sq. ft.
- Special Permit for projects on sites larger than 30,000 sq. ft.



- Maximum height set at a half-story
- Height is reduced by one story when the VC3 abuts a residential zone within 50 feet

#### **Design Standards for All Buildings**



- Maximum building length
- Architectural feature incentives (awnings, bay windows, balconies)
- Minimum sidewalk width
- Entry requirements
- Parking located in the back or under

**Build Upon Existing Successes and Strengths** 

## Mapping Principals

The following draft maps for the new Village Center Overlay Districts are intentionally meant to be reviewed and updated going forward.

These version 1.0 maps present a customized approach for each village center based on the following mapping principals:

- Earth and site visits
- and inconsistencies
- surrounding neighborhoods

• Visually analyzing street conditions and patterns through Google

Determining zoning, land use, and building type consistencies

Matching the proposed village centers zoning districts on both sides of the street where possible

Stepping down proposed village center districts as they meet the

Considering unique conditions to each area, like street access

#### PH 6 Draft District Maps Proctor St. Newtonville Theme

#### **Existing Zoning**

Business (BU)

Manufacturing (LM, M)

Multi-Residence (MR)

Single Residence (SR)

Mixed Use (MU)

Public Use & Open Space (PU, OS/R)

#### **Proposed Zoning**

Village Center 3 (VC3)

By-Right / Special Permit **Category** Footprint, max: 15,000 sf / 17,500 sf Height, max: 4.5 stories / 5.5 stories Residential, Commercial, Mixed-Use Use:

#### Village Center 2 (VC2)

**Category By-Right / Special Permit** Footprint, max: 10,000 sf / 12,500 sf Height, max: 3.5 stories / 4.5 stories Use: Residential, Commercial, Mixed-Use

#### Village Center 1 (VC1)

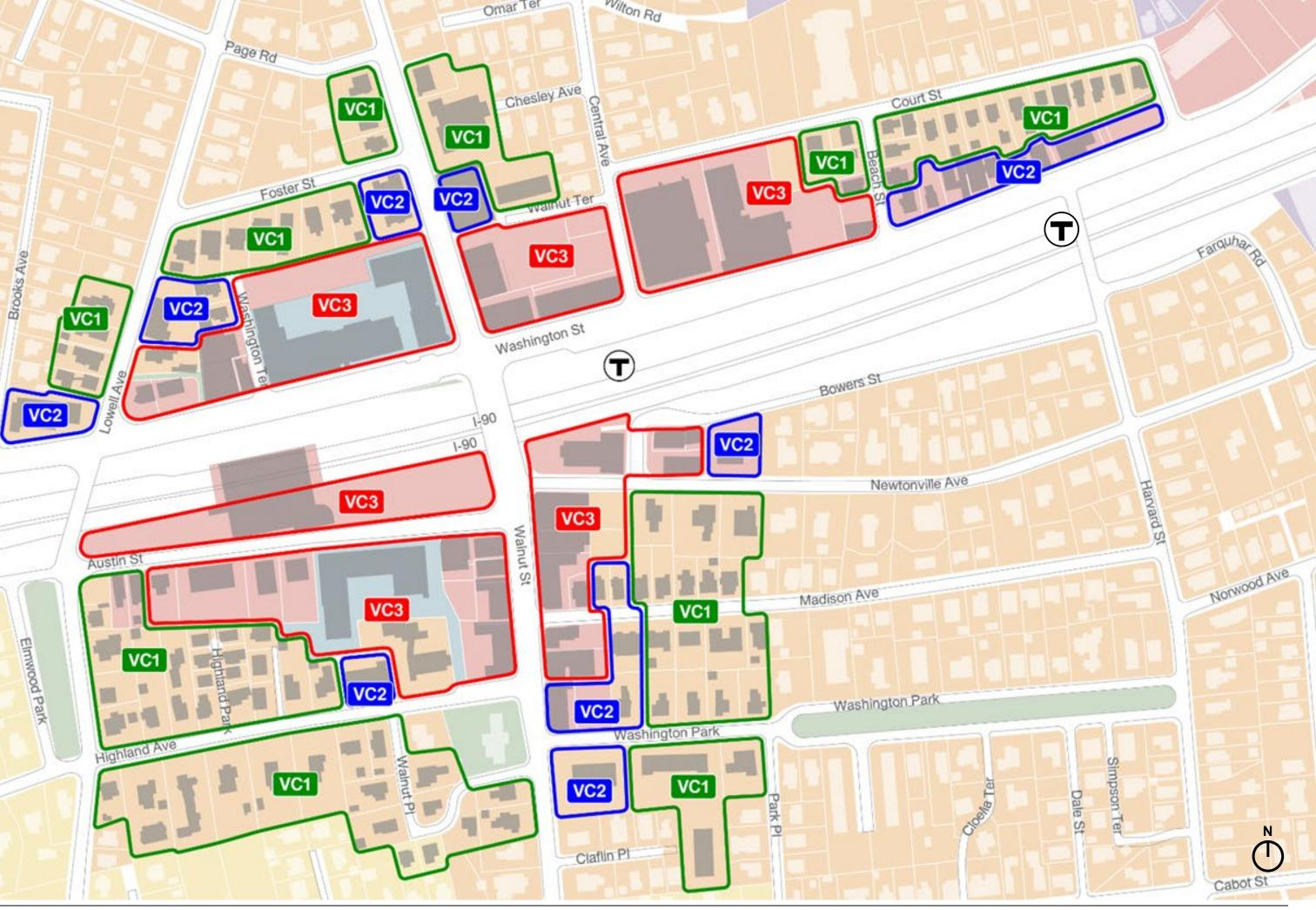
250

**Category By-Right / Special Permit** Footprint, max: 5,000 sf / 7,500 sf Height, max: 2.5 stories / 3.5 stories Residential / Commercial, Mixed-Use

Ter

300 ft

HIIRd

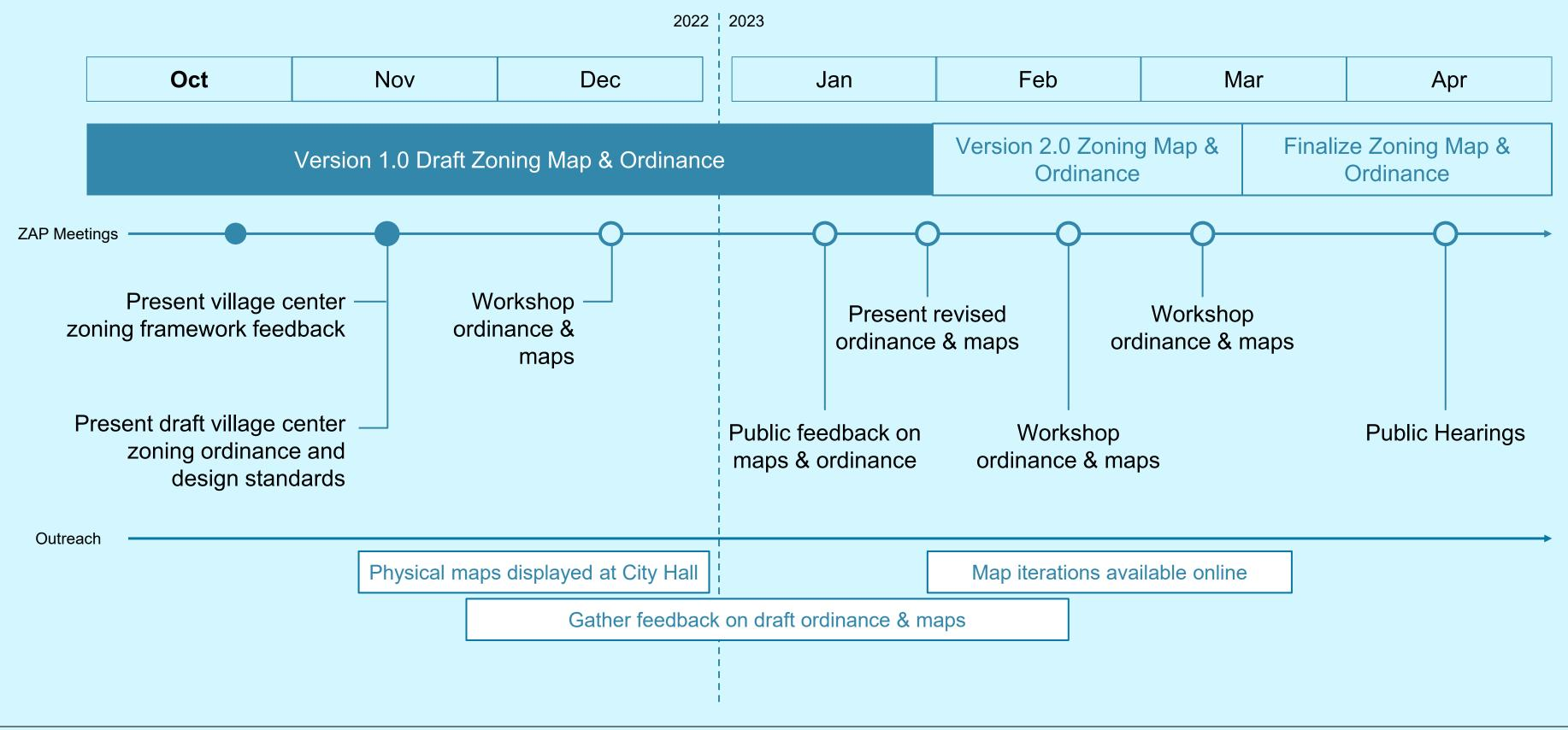


Use:

Maps Originally Released: October 24, 2022

Where We are Going

## Additional Opportunities Ahead to Review Future Proposals



## We Want to Hear From You!

## Couldn't make the session or were not able to speak? Submit comments using the Google Form by the end of 2022:

# https://newtonma.gov/vcmaps **Click Here**



## City of Newton Zoning & Planning Committee

## Thank You! More information at:

### https://www.newtonma.gov/government/planning/village-centers

### Zoning ( Redesign