

## **Zoning & Planning Committee Agenda**

# City of Newton In City Council

Monday, September 11, 2023

7:00 pm Room 204

The Zoning and Planning Committee will hold this meeting as a hybrid meeting on Monday, September 11, 2023 at 7:00 PM that the public may access in-person or virtually via Zoom. To attend this meeting via Zoom use this link: <a href="https://newtonma-gov.zoom.us/j/84930657036">https://newtonma-gov.zoom.us/j/84930657036</a> or call 1-646-558-8656 and use the following Meeting ID: 849 3065 7036.

#### **Items Scheduled for Discussion:**

#### **Public Hearing**

#206-23

Discussion and possible ordinance to allow for breweries, brew pubs, and other craft beverage production

<u>COUNCILOR LIPOF</u> requesting review, discussion, and possible ordinance amendments relative to Chapter 30 zoning ordinances pertaining to craft beverage production. Possible amendments would remove prohibition on bottling alcoholic beverages and propose opportunities for other craft beverage production and accessory retail.

Zoning & Planning Held 8-0 on 07/24/23

#277-23 Appointment of Peter Leis to the Newton Historical Commission

HER HONOR THE MAYOR appointing Peter Leis, 350 Cabot Street, Newtonville as an alternate member of the Newton Historical Commission for a term of office set to expire on April 19, 2025. (60 Days: 10/13/2023)

#290-23 Appointment of Richard Alfred to the Auburndale Historic District Commission

<u>HER HONOR THE MAYOR</u> appointing Richard Alfred, 73 Grove Street, Auburndale as a full member of the Auburndale Historic District Commission for a term of office set to expire on September 18, 2026. (60 Days: 11/04/2023)

The location of this meeting is accessible and reasonable accommodations will be provided to persons with disabilities who require assistance. If you need a reasonable accommodation, please contact the city of Newton's ADA Coordinator, Jini Fairley, at least two business days in advance of the meeting: <a href="mailto:ifairley@newtonma.gov">ifairley@newtonma.gov</a> or (617) 796-1253. The city's TTY/TDD direct line is: 617-796-1089. For the Telecommunications Relay Service (TRS), please dial 711.

**Chair's note:** The Committee will continue to review and assess the maps and proposed

amendments for each village center. Straw votes will be taken on all items.

#38-22 Request for discussion and amendments to the Zoning Ordinance and Zoning Map regarding village center districts

ZONING & PLANNING COMMITTEE requesting review, discussion and possible ordinance amendments relative to Chapter 30 zoning ordinances pertaining to Mixed Use, business districts and village districts relative to the draft Zoning Ordinance. (formerly #88-20)

Zoning & Planning Held 7-0 (Councilor Baker Not Voting) 09/07/23

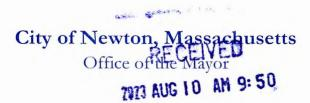
#39-22 Requesting discussion on state guidance for implementing the Housing Choice Bill

<u>COUNCILOR CROSSLEY</u> on behalf of the Zoning & Planning Committee requesting discussion on state guidance for implementing the Housing Choice element of the MA Economic Development legislation. (formerly #131-21)

Zoning & Planning Held 7-0 (Councilor Baker Not Voting) 09/07/23

Respectfully Submitted, Deborah J. Crossley, Chair





#277-23
Telephone
(617) 796-1100
Fax
(617) 796-1113
TDD/TTY
(617) 796-1089
Email
rfuller@newtonma.gov

CITY CLERK MEWTON, MA. 02450

August 7, 2023

Honorable City Council Newton City Hall 1000 Commonwealth Avenue Newton, MA 02459

To the Honorable City Councilors:

I am pleased to appoint Peter Leis of 350 Cabot Street, Newtonville 02460 as an Alternate member of the Newton Historical Commission. His term of office shall expire on April 19, 2025 and his appointment is subject to your confirmation. Mr. Leis will be completing Ms. Anne Marie Stein's prior Alternate term ending April 19, 2025.

Thank you for your attention to this matter.

Warmly,

Ruthanne Fuller

Mayor

Submit Date: Jul 27, 2023

Newton, MA Boards & Commissions

Application Form

Profile				
Peter	Garson	Leis		
First Name	Middle Initial	Last Name	to the state of th	
	A. C.	475 - DANIEL MIL		
Email Address				
350 Cabot Street				
Home Address			Suite or Apt	
Newtonville			MA	02460
City			State	Postal Code
What Ward do you live in?				
₩ Ward 2				
Primary Phone	Alternate Phone			
self - PeterLeisRealEstate.com	Realtor			
Employer	Job Title			
Which Boards would you like	to apply for?			
Newton Historical Commission: Su	ubmitted			

#### Interests & Experiences

Please tell us about yourself and why you want to serve.

#### Why are you interested in serving on a board or commission?

Membership on the Newton Historic Commission (first as an alternate) is a good fit for me considering my personal values and background. Growing up in a Colonial Framingham home and living in Victorians, I also participated in many Allston-Brighton large project development Impact Advisory Groups as a community member. And as a local Realtor, I work with a gamut of homeowners, buyers, commercial and residential agents, developers and investors. I'm naturally invested in the character of the Boston area and of Newton in particular. I really liked your perspective on finding a balance between preserving our homes and embracing home improvements, necessary development, and redevelopment. With Newton's goals of density, recent efforts on rezoning and project approvals, combined with the diverse housing of all ages, makes this a really interesting time in Newton's history. So, I included this partly this to say that I have multiple perspectives: I do have an interest and appreciation for history and architectural preservation; this area has much unique character worth saving, and am committed to Newton. And I am professionally involved as a Realtor in all manner of interests and am not fundamentally opposed to redevelopment or changes, or in some cases demolition to homes. I would bring this type of diversity to my role on the commission. Lastly, if there were to be an application in consideration in which I had some involvement (i.e., as their Realtor), I would make that known and recuse myself from that vote.

### PETER G. LEIS

#### PROFESSIONAL EXPERIENCE

Peter Leis Real Estate Solutions, Greater Boston, MA REALTOR®, Coldwell Banker, PeterLeisRealEstate.com

2021-Present

- Awarded *International Diamond Society*, representing the top 10% of Coldwell Banker agents worldwide, reflecting outstanding track record, ethics, and professionalism.
- SRES® Certification as a Specialist in Real Estate for Seniors enables assisting clients facing downsizing challenges effectively.
- Extensive network, knowledge and resources ensures buyers and homeowners complete transactions with highest degree of success and satisfaction.
- Provide expert advice and unwavering support to help make client experience stress-free. One client called us "ultra-organized, super communicative, and knowledgeable" and another noted "invaluable and accurate insight."

#### Stage to Sell, Boston, MA

2012-Present

Stage to Sell (<u>www.StageToSell.com</u>) is one of Boston's premier home stagers

#### Principal / co-owner

- Stage to Sell is committed to outstanding client satisfaction on projects of all sizes and budgets; our
  properties sell quicker and more profitably. Successfully staged over 600 properties of all sizes from city
  condos to large luxury suburban estate
- As co-owner, addressing finance, strategy, warehouse management and created custom inventory management system

#### City of Boston Development Projects, Boston, MA Impact Advisory Board Member

c2005-2018

- As a community member nominated by elected officials, represented neighborhood perspective and concerns on major development "Article 80" projects collaborating with neighbors, elected officials, project proponents and city planners to guide development projects to satisfactory conclusion.
- Significant projects include: the Guest Street Planning Study, New Balance Development Corp. Master Plan (streets, infrastructure and commuter rail planning), various New Balance Development Corp. buildings (The Track, Celtics, Bruins, residential building, retail building, headquarters). Other projects include: Stop and Shop Master Planning, 30 Penniman Rd, Arthaus building, Radius Apartments (520 Western Ave) and more.

#### naviHealth, Newton, MA

2019

Healthcare delivery B2B SaaS platform focused on highest quality patient care transitions

#### **Director of Product**

#### Led product team on a large SaaS B2B Health IT platform focusing on heathcare transitions.

- Directed product team for the Care Transition Platform (CTP), providing high quality and timely health care transitions (\$70MM+ annual revenue) from 800+ acute hospitals to 14,000+ post-acute care (PAC) facilities.
- Reporting to the CIO, directed and managed a team of 15 product managers, product owners and
  user experience (UX) designers during organizational transformation of roles, titles, and duties. The

- team defined the product execution pipeline for 175 engineering colleagues across a dozen Scrum teams
- Regularly presented to C-level executive leadership team to ensure product-corporate alignment in time of corporate strategic shift. Helped to revise product governance model to emphasize value delivery and establish/execute initiatives based on Lean and Agile principles.

IQVIA (Formerly QuintilesIMS), Real-World Evidence Solutions, Cambridge, MA Large B2B SaaS / PaaS Health IT platform practice

2017 - 2019

Quintiles and IMS Health merged, becoming IQVIA in November 2017. Led product team on a large SaaS-Based B2B Health IT platform.

#### **IT Director, Product Manager**

- Founded 18-member international Sustaining Engineering Team to address high priority customer issues on a large enterprise healthcare system. Directed multi-functional team, established processes, KPIs. Immediately provided pressure value for core product teams, allowing increased focus on planned releases.
- Directed international product team focused on Gateway, the UX front end of the core platform. Set product direction for key current client needs, and 2.0 architecture supporting future growth.
- Directed creation of innovative product to rapidly realize strategic value resulting from merger of Quintiles and IMS Health. Released Lean minimal viable product (MVP) to link patient systems in 8 months; product enabled new line of business leading to enterprise sales.

#### PRI-MED INLIGHT EHR, Boston, MA

2015 - 2017

Cloud-based HealthIT Electronic Health Record (EHR) and patient engagement platform

Program Manager for InLight, a cloud-based health IT suite improving patient well-being and doctor's practices.

#### **Program Manager**

- Orchestrated roadmap and high-quality delivery of new EHR offerings through a 30-person tech team plus 20 stakeholders including senior managers and clinical advisors.
- Drove Scrum sprints and monthly releases to meet customer expectations and market demands: 90% on pre-published release date, 100% within one week of target. Mentored product teams on Scrum best practices.
- Implemented process improvement and InLight product advancement via coordination with contractors, other product teams (practice management, mobile, and data analytics) and other functions (e.g. marketing).
- Led company-wide product updates and demos and facilitated weekly alignment of product market-based priorities and execution strategies (attendees: President, CTO, other managers).

#### MEYOU HEALTH, Boston, MA

2013 - 2014

MeYou Health develops consumer wellness solutions via B2B healthcare channels.

Focused on envisioning and designing a web and mobile product suite for weight management, melding best practices from the latest research in obesity, habit design and behavior change into a mobile-first experience.

#### **Product Manager**

 Spearheaded Lean product development process to envision new weight management product, and led team through product definition, prototyping, and user interface mock-ups. Shaped healthy eating habits product by integrating latest domain research, game mechanics, mobile features, and genuine social interaction. Managed third-party brand identity providers to on-time and in-budget deliverables.

Peter G. Leis · Page 2 of 4

- Performed market and competitor analysis, persona creation and customer identification (including ethnographic research). Worked closely with visual design, game design, and content development staff.
- Engaged in deep domain research on obesity, food/nutrition, behavior change, habit design, quantified self, mindfulness, and self-efficacy. Collaborated with Senior Medical Officer on methodology and drove mobile-first, iOS strategy.

#### HARVARD BUSINESS SCHOOL, Boston, MA

2001 - 2012

Program Manager, Strategic Projects, Information Technology Group (2010 - 2012)

 Managed 14 member Agile software team in planning, prioritizing and implementation of MBA and Doctoral SaaS Learning Management System (LMS) for 1,900 students, 220 faculty, and all teaching support staff with budget of approx. \$2.5M. Created roadmap for disposition of legacy systems to guide planning of Student Information System (SIS) and LMS integration projects.

#### Senior Project Manager and Client Services Technology Advisor, Information Technology Group (2001 - 2010)

- Primary liaison from the IT Group to Alumni Relations, MBA Program and the Doctoral Programs, guided IT portfolio prioritization. Managed creation of innovative web-based solutions across HBS academic programs and administrative departments. Grew and maintained product roadmap, managed Agile Teams and vendor solutions for 33 web-based applications, achieving the highest software team performance scores (FY09) and 92% on-time deliverables (FY10), far exceeding industry standards.
- Conceptualized IT strategies and solutions for key departments (academic programs, operations, HR, and alumni relations), including product and vendor analysis, costs/benefits, and risks. Early adopter and advocate in IT department Agile transformation. Acknowledged contributor in white paper "Agile: Adopting a New Methodology at Harvard Business School"

#### MOLECULAR, INC. (formerly Tvisions, acquired by Isobar), Watertown, MA

2000 - 2001

Molecular identified and built Internet business solutions for Global 1000 companies.

#### **Project Manager**

Managed projects for Analog Devices, a \$3M/year cornerstone S&P 500 client portfolio. Managed client's first internationalization projects (Japan, Ireland) helping to establish success of intranet strategy. Trainer of project management, Earned Value Management, and team building for 50+ new hires.

#### EDUCATION DEVELOPMENT CENTER, INC., Newton, MA

1995 - 1999

EDC is a leading non-profit education and health organization with more than 300 projects worldwide.

#### **Senior Technology Associate**

Advised Senior Vice President and division managers on IT strategy and represented division on corporate technology initiatives. Established and implemented technical direction for national/regional substance abuse prevention resource centers. National presenter / trainer.

#### **EDUCATION**

HARVARD UNIVERSITY GRADUATE SCHOOL OF EDUCATION, Cambridge, MA Master of Education, concentration in Technology in Education (TIE)

LEHIGH UNIVERSITY, Bethlehem, PA
Bachelor of Arts, double major in Philosophy and Cognitive Science

Peter G. Leis · Page 3 of 4

#### **CERTIFICATIONS**

- Project Management Professional (PMP) from the Project Management Institute (PMI), 2009 2020.
- Certified ScrumMaster (CSM) from the Scrum Alliance, 2006.

#### **AFFILIATIONS**

- Lifelong wellness focus such as member of November Project athletic group and Community Rowing teams. 15+ year Head of the Charles volunteer.
- Community Impact Advisory Board member for Boston redevelopment projects to improve city sustainability and quality of life.
- Agile Product Open (APO) affinity group volunteer. c.2015-2020

#### **LANGUAGE**

Conversational Spanish.



## City of Newton, Massachusetts Office of the Mayor

#290-23
Telephone
(617) 796-1100
Fax
(617) 796-1113
TDD/TTY
(617) 796-1089
Email
rfuller@newtonma.gov

August 7, 2023

Honorable City Council Newton City Hall 1000 Commonwealth Avenue Newton, MA 02459

To the Honorable City Councilors:

I am pleased to appoint Richard Alfred of 73 Grove Street, Auburndale 02466 as a full member of the Auburndale Historic District Commission. His term of office shall expire September 18, 2026 and his appointment is subject to your confirmation.

Mr. Richard Alfred is currently serving on the commission as an Alternate member. Mr. Alfred has been selected to serve as a full member therefore Mr. Alfred will be serving the term expiring September 18, 2026.

Thank you for your attention to this matter.

Warmly,

Ruthanne Fuller

Mayor

CITY CLERK

RECEIVED 7073 AUG 28 PM 2:

Newton, MA Boards & Commissions

Submit Date: Feb 07, 2022

## **Application Form**

Profile			
Richard First Name	L Alfred Middle Initial Last Name	· · ·	
Email Address			
73 Grove Street		144-опорадил (малимарра)	
Home Address		Suite or Apt	
Auburndale		MA	02466
What Ward do you liv	ve in?	State	Postal Code
₩ Ward 4			
Primary Phone	Alternate Phone		
Retired Employer	Member Job Title		
Which Boards would	you like to apply for?		
Auburndale Historic Dist	trict Commission: Submitted	and the second s	
Interests & Experier	nces		
Please tell us about yo	urself and why you want to serve.		
Why are you intereste	ed in serving on a board or commi	ssion?	
Because my job at a par AHDC meetings. Mayor Alternate, which I did se attend most if not all AH designated as a full men	g members of the AHDC and served as rtner in a national law firm required me Fuller therefore suggested that I chang veral years ago. I retired almost 2 years DC meetings, usually serving as an Alto mber for voting and discussion purposes of for me to resume my full membership	to travel frequently, I oftone my status on the Comes ago, and now find that ernate needed for a qual s. Since I am now usual	en could not attend mission to I am able to rom and
RLA Bio 4.2021.docx			

Richard L Alfred

#### Richard L. Alfred

Contact: 73 Grove Street, Auburndale, MA 024



#### Career

Labor and employment complex litigation partner at Seyfarth Shaw LLP's Boston office representing management primarily in wage and hour class and collective actions under federal and state laws in multiple federal and state jurisdictions throughout the United States. Retired 2020.

#### Experience

2000 – 2019	Equity Partner, Seyfarth Shaw LLP Firm-wide Executive and Compensation Committees (2013 – 2019) Nat'l. Labor & Employment Dept. Leadership Team (2003 – 2019) Chair, Nat'l Wage & Hour Litigation Group (2005 – 2019) Chair, Boston Office Labor & Employment Dept. (2002 – 2013)
	Chambers U.S.A Ranked Band 1 for Massachusetts Labor & Employment Lawyers (2003 – 2020)
1984 – 2000	Equity Partner, Hill & Barlow, P.C. Boston, Massachusetts Chair, Labor & Employment Department
1981 – 1984	Associate, Hill & Barlow, P.C.
1978 – 1981	Associate, Flamm, Kaplan, Paven & Feinberg Boston, Massachusetts Represented unions and pension funds in labor matters

#### **Education**

J.D., Harvard Law School (1978)

B.A., Harvard College, magna cum laude (1975)

L'Université de Strasbourg, Faculté des Lettres (1972-73)

Certified Lean Six Sigma Yellow Belt

#### **Admissions**

Illinois

Massachusetts

New York

#### **Courts**

Supreme Court of the United States

- U.S. Courts of Appeals for the First, Second, Third, Fourth, Eighth, and Ninth Circuits
- U.S. Court of Appeals for the District of Columbia Circuit
- U.S. District Court for the District of Colorado
- U.S. District Court for the District of Connecticut
- U.S. District Court for the District of Massachusetts
- U.S. District Court for the Eastern, Southern and Western Districts of New York

Massachusetts Supreme Judicial Court

Supreme Court of Illinois

#### **Affiliations**

College of Labor and Employment Lawyers (Elected Fellow, 2000; Former Chair, First Circuit Credentials Committee)

American Bar Association (Labor & Employment Law Section, Employee Rights and Responsibilities Committee, Management Co-Chair of Class Action and Complex Litigation Subcommittee)

American Employment Law Council (1998-present)

Hearing Officer, Massachusetts Board of Bar Overseers (1990-1996)

Massachusetts Bar Association (Past Chair, Labor & Employment Law Section Council)

#### Legislative and Regulatory Testimony

United States House of Representatives, Committee on Education and the Workforce, Subcommittee on Workforce Protections -- Hearing, "The Fair Labor Standards Act: Is It Meeting the Needs of the Twenty-First Century Workplace?" Witness and Written Testimony (July 14, 2011)

#### Community Involvement

Historic District Commission, Auburndale, Massachusetts (2007 – present)

Massachusetts Democratic State Committee, Elected Member (2000 – 2005)

Newton School Committee, Publicly Elected Member, Newton, Massachusetts (1994 – 1996, 1996 – 1998, 1998 – 2000)



## City of Newton, Massachusetts

### Department of Planning and Development 1000 Commonwealth Avenue Newton, Massachusetts 02459

Telephone (617) 796-1120 Telefax (617) 796-1142 TDD/TTY (617) 796-1089 www.newtonma.gov

Barney S. Heath Director

#### **MEMORANDUM**

DATE: August 18, 2023

TO: Councilor Deborah Crossley, Chair, Zoning & Planning Committee

Members of the Zoning & Planning Committee

FROM: Barney Heath, Director, Department of Planning and Development

Jennifer Caira, Deputy Director Department of Planning and Development

Zachery LeMel, Chief of Long Range Planning

Joe Iadonisi, Planning Associate

RE: #38-22 Discussion and review relative to the draft Zoning Ordinance regarding village centers

> ZONING & PLANNING COMMITTEE requesting review, discussion and possible ordinance amendments relative to Chapter 30 zoning ordinances pertaining to Mixed Use, business districts

and village districts relative to the draft Zoning Ordinance. (formerly #88-20)

#39-22 Requesting discussion on state guidance for implementing the Housing Choice Bill COUNCILOR CROSSLEY on behalf of the Zoning & Planning Committee requesting discussion on state guidance for implementing the Housing Choice element of the MA Economic Development

legislation. (formerly #131-21)

**MEETING:** August 21, 2023

CC: City Council

**Planning Board** 

Jonathan Yeo, Chief Operating Officer

#### Village Center Overlay District (VCOD) – Version 2.0 Zoning Map Amendments

The Newton Planning Department, under the guidance of the City Council's Zoning and Planning Committee (ZAP) and in close collaboration with our consultant Utile, released the Version 2.0 Village Center Overlay District (VCOD) Zoning Maps at April 24, 2023 ZAP meeting. See these links to the presentation and a citywide map here. Additional information can be found on the Village Center webpage.

At this upcoming Monday, August 21 (5:30pm start time) ZAP meeting, the Committee will review and hold straw votes on proposed VCOD map amendments village center by village center. Planning staff have compiled all amendments received from individual city councilors, community groups, community members, and property owners. These various proposed changes to the current version 2.0 VCOD map are presented, without any endorsement from Planning, as a spreadsheet (Attachment A) and as village center maps (Attachment B).

Staff have worked to catalog every recommendation received. However, some may have been missed in error.



#### **VCOD Zoning Map and MBTA Compliance**

Any VCOD map changes ZAP votes to accept will have to be input into the MBTA compliance model following the outcome of the meeting. If the amended map is not MBTA Communities compliant, Planning staff will provide a recommendation of revisions to address the non-compliance for ZAP approval.

#### **Next Steps**

Following the August 21, 2023 ZAP meeting, Planning staff will incorporate all amendments voted on by ZAP to be released with the VCOD zoning text as Version 3.0. Version 3.0 will be shared in September in advance of the continued public hearing, scheduled for September 26, 2023.

#### Attachments

Attachment A Spreadsheet - Compiled Version 2.0 VCOD Map Amendments

Attachment B Village Center Maps - Compiled Version 2.0 VCOD Map Amendments

STREET NUMBER STREET NAME SUBMITTOR PROPOSED AMENDMENT

AUBURNDALE			
20-58	Ash St.	City Councilor	Add to VC2
20-58	Ash St.	Community Group	Add to VC2
45	Ash St.	City Councilor	Convert MRT to VC2
271-289, 305-307, 309-349	Auburn St.	City Councilor	Convert from VC3 to VC2
305-349	Auburn St.	City Councilor	Convert from VC3 to VC2
409-421	Auburn St.	Community Group	Add to VC2
409-421	Auburn St.	City Councilor	Add to VC2
8-10, 15-19	Central Close	Community Group	Add to MRT
132-138	Central St.	Community Group	Add to MRT
7-27, 14-40	Central Terrace	Community Group	Add to MRT
2000-2058	Commonwealth Ave.	Community Group	Convert VC2 to VC3
2000-2058	Commonwealth Ave.	City Councilor	Convert VC2 to VC3
2066-2114	Commonwealth Ave.	City Councilor	Convert from VC2 to VC1
2090-2102	Commonwealth Ave.	Property Owner	Convert VC2 to VC3
2115-2121	Commonwealth Ave.	Community Group	Add to MRT
2133-2171	Commonwealth Ave.	Community Group	Add to MRT
2202-2240	Commonwealth Ave.	Community Group	Add to VC2
10	Elberta Terrace	Community Group	Add to MRT
29-35	Grove St.	Community Group	Add to MRT
14	Hancock St.	Community Group	Add to MRT
9, 10, 18, 19	Higgins St.	Community Group	Add to MRT
395	Lexington St.	Community Group	Add to MRT
450	Lexington St.	City Councilor	Convert from VC3 to VC2
451	Lexington St.	City Councilor	Convert from VC3 to VC2
409-411, 417-423	Lexington St.	Property Owner	Convert VC2 to VC3
409-427, 430-442	Lexington St.	City Councilor	Convert from VC2 to VC1
11-29 and SBL 41015 0007	Melrose St.	City Councilor	Convert VC2 to MRT
211-235	Melrose St.	Community Group	Add to MRT
224-232	Melrose St.	Community Group	Add to MRT
264-268	Melrose St.	City Councilor	Convert VC2 to MRT
278-282	Melrose St.	City Councilor	Convert from VC3 to MRT
278-286	Melrose St.	City Councilor	Convert from VC3 to VC2
284-286	Melrose St.	City Councilor	Convert from VC3 to VC1
3-23, 12	Regina Rd.	Community Group	Add to MRT
1, 7, 11. 14	Regina Terrace	Community Group	Add to MRT
4-48	Ware Rd.	Community Group	Add to MRT
9-65	Woodbine St.	Community Group	Add to VC2
	ELIO	T / ROUTE 9	
52, 53	Aberdeen St.	City Councilor	Convert from VC1 to MRT
11-27, 14-20	Bacon Place	Community Group	Add to MRT
12-18, 11-25	Bemuth Rd.	Community Group	Add to MRT
29-33	Bemuth Rd.	City Councilor	Convert from VC1 to MRT
87-99	Bowdoin St.	City Councilor	Add to MRT

STREET NUMBER	STREET NAME	SUBMITTOR	PROPOSED AMENDMENT
87-99	Bowdoin St.	Community Group	Add to MRT
39-41, 42	Boylston Rd.	City Councilor	Convert from VC1 to MRT
653-721, 672-712	Boylston St.	City Councilor	Remove from VCOD
653-757	Boylston St.	City Councilor	Remove from VCOD
672-838	Boylston St.	City Councilor	Remove from VCOD
775-865	Boylston St.	City Councilor	Convert from VC1 to MRT
896-904	Boylston St.	City Councilor	Remove from VCOD
904	Boylston St.	City Councilor	Convert from VC1 to VC3
1029	Boylston St.	City Councilor	Convert from VC1 to MRT
1006-1042	Boylston St.	City Councilor	Convert from VC1 to MRT
1077-1161, 1064-1156	Boylston St.	City Councilor	Convert from VC1 to MRT
1176-1207	Boylston St.	City Councilor	Remove from VCOD
11-73, 26-40, 72	Canterbury Rd.	Community Group	Add to MRT
1664-1670	Centre St.	City Councilor	Convert from VC1 to MRT
6-12, 9-15	Charles St.	Community Group	Add to MRT
10-90	Circuit Ave.	Community Group	Add to MRT
9-19, 51-65	Circuit Ave.	Community Group	Add to MRT
81-84	Cloverdale Rd.	City Councilor	Remove from VCOD
3-5	Cragmore Rd.	City Councilor	Remove from VCOD
85	Cragmore Rd.	Community Group	Add to MRT
10	Curtis St.	City Councilor	Add to VC3
3, 7-9	Curtis St.	City Councilor	Remove from VCOD
3, 7-9	Curtis St.	City Councilor	Convert from VC1 to VC2
10-12	Dedham St.	City Councilor	Add to VC2
10-12	Dedham St.	City Councilor	Add to VC1
57, 60	Dickerman Rd.	City Councilor	Convert from VC1 to MRT
61-83	Dickerman Rd.	Community Group	Add to MRT
72	Dickerman Rd.	Community Group	Add to MRT
141	Dickerman Rd.	Community Group	Add to MRT
111-127	Dickerman Rd.	Community Group	Add to MRT
116-148	Dickerman Rd.	Community Group	Add to MRT
5-33	Eliot St.	City Councilor	Convert from VC1 to MRT
45-129	Eliot St.	Community Group	Add to MRT
48-102	Erie Ave.	Community Group	Add to MRT
57-99	Erie Ave.	Community Group	Add to MRT
57-99, 48-102	Erie Ave.	City Councilor	Add to MRT
114-116, 123	Floral St.	City Councilor	Convert from VC1 to MRT
1-21, 4-22	Frances St.	Community Group	Add to MRT
15- 47, 16-52	Harrison St.	Community Group	Add to MRT
16-20	Harrison St.	City Councilor	Add to MRT
68, 77	Hartford St.	City Councilor	Convert from VC1 to MRT
11-23	Hemlock Rd.	Community Group	Add to MRT
5	Hersey St.	City Councilor	Remove from VCOD
5	Hickory Cliff Rd.	City Councilor	Remove from VCOD
24-46	Hickory Cliff Rd.	Community Group	Add to MRT

STREET NUMBER	STREET NAME	SUBMITTOR	PROPOSED AMENDMENT
1-25, 10-18	Josselyn Pl.	Community Group	Add to MRT
87-173	Lincoln St.	City Councilor	Add to MRT
122-170	Lincoln St.	Community Group	Add to MRT
122-170	Lincoln St.	City Councilor	Add to MRT
143-173	Lincoln St.	Community Group	Add to MRT
186-238	Lincoln St.	Community Group	Add to MRT
186-238	Lincoln St.	City Councilor	Add to MRT
189-219	Lincoln St.	Community Group	Add to MRT
189-235	Lincoln St.	City Councilor	Add to MRT
224-238	Lincoln St.	Community Group	Add to MRT
227-235	Lincoln St.	Community Group	Add to MRT
4, 5	Margaret Rd.	City Councilor	Convert VC1 to MRT
5-81, 4-82	Margaret Rd.	Community Group	Add to MRT
4	Meredith Ave.	City Councilor	Convert from VC1 to MRT
8-22	Meredith Ave.	Community Group	Add to MRT
18-28	Mountford Rd.	Community Group	Add to MRT
3-37, 10-36	Oak Terrace	Community Group	Add to MRT
3-5	Payne Rd.	City Councilor	Remove from VCOD
3-5	Payne Rd.	City Councilor	Remove from VCOD
4-20, 21-27	Randolph St.	Community Group	Add to MRT
3-11, 4-18	Ridgeway Ter.	Community Group	Add to MRT
6-128, 15, 27-103	Roundwood Rd.	Community Group	Add to MRT
11-15, 12	Suban Pl.	Community Group	Add to MRT
9-75	Thurston Rd.	Community Group	Add to MRT
9, 20-28	Wade St.	City Councilor	Remove from VCOD
19-69, 8-62	Waldorf Rd.	Community Group	Add to MRT
5	Walnut Hill Rd.	City Councilor	Remove from VCOD
5	Walnut Hill Rd.	City Councilor	Remove from VCOD
1241-1243, 1246-1248	Walnut St.	City Councilor	Convert from VC1 to MRT
1265	Walnut St.	City Councilor	Remove from VCOD
31	Winchester St.	City Councilor	Convert from VC1 to VC3
49-51, 40-90	Winchester St.	City Councilor	Add to VC3
98-100	Winchester St.	City Councilor	Add to VC2
98-100	Winchester St.	City Councilor	Add to VC1
70	Woodcliff Rd.	City Councilor	Remove from VCOD
85, 88	Woodcliff Rd.	City Councilor	Remove from VCOD
22-54	Woodward St.	Community Group	Add to MRT
22-54	Woodward St.	City Councilor	Add to MRT
25-27	Woodward St.	Community Group	Add to MRT
25-47	Woodward St.	City Councilor	Add to MRT
39-47	Woodward St.	Community Group	Add to MRT
71-107	Woodward St.	Community Group	Add to MRT
94	Woodward St.	Community Group	Add to MRT
110	Woodward St.	Community Group	Add to MRT

STREET NUMBER	STREET NAME	SUBMITTOR	PROPOSED AMENDMENT	
	FO	UR CORNERS		
858-862	Beacon St.	Community Group	Convert MRT to VC2	
1062	Beacon St.	<b>Property Owner</b>	Add to VC2	
1082	Beacon St.	Community Group	Convert VC2 to VC3	
1087	Beacon St.	Community Group	Convert VC2 to VC3	
1094-1126	Beacon St.	Community Group	Convert VC2 to VC3	
1099	Beacon St.	Community Group	Convert VC2 to VC3	
77	Beaconwood Rd.	City Councilor	Convert MRT to VC2	
54-60	Brentwood Ave.	City Councilor	Add to MRT	
858-862	Walnut St.	City Councilor	Convert MRT to VC2	
858-862	Walnut St.	City Councilor	Convert MRT to VC2	
870-880	Walnut St.	Community Group	Convert VC2 to VC3	
899-901	Walnut St.	Community Group	Convert VC2 to VC3	
	LOWER FALLS			

	NEW	TON CENTRE	
680-692, 677-701	Beacon St.	Community Group	Add to MRT
711-731	Beacon St.	City Councilor	Remove from VCOD
776-808, SBL 62009 0014	Beacon St.	City Councilor	Convert from VC3 to VC2
837-847	Beacon St.	City Councilor	Convert MRT to VC3
837-847	Beacon St.	Community Group	Convert MRT to VC3
837-851	Beacon St.	City Councilor	Convert MRT to VC2
853-855	Beacon St.	City Councilor	Convert MRT to VC1
876-888	Beacon St.	City Councilor	Add to MRT
876-888, 877-891	Beacon St.	Community Group	Add to MRT
1148-1298, 1179-1301	Centre St.	City Councilor	Convert from VC3 to VC2
1317-1321	Centre St.	Resident	Convert VC2 to VC3
1345-1365	Centre St.	City Councilor	Convert MRT to VC2
62	Chase St.	City Councilor	Remove from VCOD
11-41, 10-42	Chelsey Rd.	City Councilor	Remove from VCOD
40-60	Crescent Ave.	City Councilor	Add to MRT
64-90	Crescent Ave.	Community Group	Convert MRT to VC2
64-90	Crescent Ave.	City Councilor	Convert MRT to VC2
62-86	Dalton Rd.	City Councilor	Remove from VCOD
55-85, 70-82	Elgin St.	City Councilor	Remove from VCOD
26-58	Everett St.	City Councilor	Remove from VCOD
9-17, 20-22	Glazer Rd.	City Councilor	Remove from VCOD
41-117	Glen Ave.	City Councilor	Remove from VCOD
17-31	Herrick Rd.	City Councilor	Convert from VC3 to VC2
52-128	Herrick Rd.	City Councilor	Remove from VCOD
9-37	Knowles St.	City Councilor	Remove from VCOD
47-61	Langley Rd.	City Councilor	Convert from VC3 to VC2
92	Langley Rd.	Property Owner	Convert VC2 to VC3
95-145, 100-154	Langley Rd.	City Councilor	Remove from VCOD
12-14	Lyman St.	City Councilor	Convert from VC3 to VC2

STREET NUMBER	STREET NAME	SUBMITTOR	PROPOSED AMENDMENT
SBL 61032 0001	Lyman St.	City Councilor	Remove from VCOD
9-27, 14-28	Maple Park	City Councilor	Remove from VCOD
10-70	Norwood Ave.	City Councilor	Add to MRT
55-85	Norwood Ave.	City Councilor	Add to VC2
33-77	Paul St.	Community Group	Convert MRT to VC2
33-77	Paul St.	City Councilor	Convert MRT to VC2
38-56	Paul St.	City Councilor	Remove from VCOD
12-17	Pelham St.	City Councilor	Convert from VC3 to VC2
40-50, 49	Pelham St.	City Councilor	Remove from VCOD
35	Pleasant St.	City Councilor	Remove from VCOD
3-63, 18-56	Ripley St.	City Councilor	Remove from VCOD
166	Sumner St.	City Councilor	Remove from VCOD
191-195	Sumner St.	City Councilor	Convert from VC3 to VC2
6-26, 9-31	Trowbridge St.	City Councilor	Add to MRT
SBLs 61036 0010 61036			
0011, 61036 0011B, 61036			
0011D	Union St.	City Councilor	Convert from VC3 to VC2
49-105, 50-70	Union St.	City Councilor	Convert from VC3 to VC2
109, 128-170	Warren St.	City Councilor	Remove from VCOD
	NEW	TON CORNER	
12-14	Avon Place	Community Group	Convert from VC3 to VC2
12-14, SBL 12009 0006	Avon Place	City Councilor	Convert from VC3 to VC2
249-291, 258, 270-292	Centre St.	City Councilor	Convert from VC3 to VC2
427-447, 400-430	Centre St.	City Councilor	Convert from VC3 to VC2
457-465	Centre St.	Community Group	Convert VC2 to MRT
30-34, 31	Channing St.	City Councilor	Convert from VC3 to VC2
30-34, 31	Channing St.	Community Group	Convert from VC3 to VC2
32-34, 31	Channing St.	City Councilor	Convert from VC3 to VC2
185	Charlesbank Rd.	City Councilor	Add to VC2
185	Charlesbank Rd.	Community Group	Add to VC2
276-278	Church St.	City Councilor	Convert from VC3 to VC2
9-31	Elmwood St.	Community Group	Convert VC2 to MRT
1	Hermon Terrace	City Councilor	Add to MRT
1	Hermon Terrace	Community Group	Add to MRT
28	Hovey St.	Community Group	Convert from VC3 to VC2
55	Jefferson St.	Community Group	Add to VC2
31-51, 44-62	Jefferson St.	City Councilor	Add to MRT
31-51, 44-62	Jefferson St.	Community Group	Add to MRT
65	Jefferson St.	City Councilor	Convert from VC3 to VC2
13	Nonantum Place	City Councilor	Add to MRT
13	Nonantum Place	Community Group	Add to MRT
33-35	Nonantum Place	City Councilor	Add to VC2
33-35	Nonantum Place	Community Group	Add to VC2
12-54	Park St.	Community Group	Convert VC2 to MRT
21-27	Peabody St.	City Councilor	Convert from VC3 to VC2

STREET NUMBER	STREET NAME	SUBMITTOR	PROPOSED AMENDMENT
21-27	Peabody St.	Community Group	Convert from VC3 to VC2
21-27	Peabody St.	City Councilor	Convert from VC3 to VC2
19	Pearl St.	City Councilor	Convert from VC3 to VC2
12-46	Richardson St.	City Councilor	Convert VC2 to MRT
12-46	Richardson St.	Community Group	Convert VC2 to MRT
42	Thornton St.	Community Group	Convert from VC3 to VC2
42-44	Thornton St.	City Councilor	Convert from VC3 to VC2
42-44, SBL 12009 0008	Thornton St.	City Councilor	Convert from VC3 to VC2
315-327	Tremont St.	Community Group	Convert VC2 to MRT
172-184	Washington St.	Community Group	Convert VC2 to MRT
227	Washington St.	City Councilor	Add to VC2
227	Washington St.	Community Group	Add to VC2
235-431	Washington St.	City Councilor	Convert from VC3 to VC2
35-37	William St.	City Councilor	Add to MRT
35-37	William St.	Community Group	Add to MRT
	NEW	TON HIGHLANDS	
115-191, 118-184	Allerton Rd.	City Councilor	Remove from VCOD
1547	Centre St.	City Councilor	Add to MRT
1637	Centre St.	City Councilor	Convert from VC3 to VC2
62-68	Chester St.	City Councilor	Remove from VCOD
40-56	Columbus St.	City Councilor	Remove from VCOD
63-69	Columbus St.	City Councilor	Remove from VCOD
11-17, 12-20	Cushing St.	City Councilor	Remove from VCOD
10-12	Dedham St.	City Councilor	Add to VC1
72	Floral St.	City Councilor	Convert from VC3 to VC2
3-5	Forest St.	City Councilor	Add to MRT
3-5	Forest St.	Community Group	Add to MRT
41-57	Hyde St.	City Councilor	Add to MRT
50-54	Hyde St.	City Councilor	Add to MRT
68-82	Hyde St.	City Councilor	Add to MRT
112-128	Hyde St.	City Councilor	Remove from VCOD
219-271, 242-284	Lake Ave.	City Councilor	Add to MRT
87-99	Lincoln St.	Community Group	Add to MRT
111-135	Lincoln St.	Community Group	Add to MRT
15	Rogers St.	City Councilor	Add to MRT
14	Standish St.	City Councilor	Remove from VCOD
1047-1105, 1048-1110	Walnut St.	Community Group	Add to MRT
1065-1105, 1066-1110	Walnut St.	City Councilor	Add to MRT
1135-1145	Walnut St.	City Councilor	Convert from VC2 to VC1
1181-1203, 1186-1194	Walnut St.	City Councilor	Convert from VC3 to VC2
49-51, 40-90	Winchester St.	City Councilor	Add to VC2
98-100	Winchester St.	City Councilor	Add to VC1
15-55	Woodcliff Rd.	City Councilor	Remove from VCOD
	N	IEWTONVILLE	

STREET NUMBER	STREET NAME	SUBMITTOR	PROPOSED AMENDMENT
68-72	Austin St.	City Councilor	Convert from VC3 to MRT
74-86	Bowers St.	City Councilor	Convert from VC3 to VC2
77-85	Central Ave.	Community Group	Add to MRT
80-102	Central Ave.	Community Group	Add to MRT
93-105	Central Ave.	Community Group	Add to VC2
107-119	Central Ave.	City Councilor	Convert from VC3 to VC2
25-111	Court St.	Community Group	Add to MRT
90-92	Court St.	City Councilor	Convert from VC3 to VC2
47	Harvard St.	Community Group	Add to MRT
63-67	Harvard St.	Community Group	Add to MRT
19	Highland Ave.	City Councilor	Convert from VC3 to VC2
162	Lowell Ave.	City Councilor	Convert from VC3 to VC2
12-72	Madison Ave.	Community Group	Add to MRT
11-75	Madison Ave.	Community Group	Add to MRT
108	Madison Ave.	City Councilor	Convert from VC3 to VC2
355-393, 356-416	Newtonville Ave.	Community Group	Add to MRT
439, 454-456	Newtonville Ave.	City Councilor	Convert from VC3 to VC2
221-227	Walnut St.	Property Owner	Add to VC2
246-254, 288, 304-334, 303	3-		
335, 309R	Walnut St.	City Councilor	Convert from VC3 to VC2
324-348	Walnut St.	City Councilor	Convert from VC3 to VC2
1-6	Walnut Terrace	Community Group	Add to VC2
61-73	Washington Park	Community Group	Add to MRT
641	Washington St.	City Councilor	Add to VC3
675	Washington St.	City Councilor	Add to VC2
743-773	Washington St.	City Councilor	Convert from VC3 to VC2
899-911	Washington St.	City Councilor	Convert from VC3 to VC2
17-21	Washington Terrace	Property Owner	Convert VC2 to VC3
9-15	Wilton Rd.	Community Group	Add to MRT
	NO	NANTUM	
17-19, 18	Barrieau Ct.	City Councilor	Add to MRT
352-360	Nevada St.	City Councilor	Add to MRT
290	Watertown St.	<b>Property Owner</b>	Add to VC2
405-451, 414-452	Watertown St.	City Councilor	Convert VC2 to VC3
421-451	Watertown St.	Community Group	Convert VC2 to VC3
460-474	Watertown St.	City Councilor	Add to MRT
468-474	Watertown St.	Community Group	Add to MRT
		MPSONVILLE	
325, 327	Boylston St.	City Councilor	Convert from VC3 to VC2
335-345	Boylston St.	City Councilor	Convert from VC3 to VC2
373-387	Boylston St.	City Councilor	Convert from VC3 to VC2
1-31	Jackson St.	City Councilor	Convert from VC3 to VC2
30-34	Jackson St.	City Councilor	Convert from VC3 to VC2
22-24	John St.	Property Owner	Convert MRT to VC2
405-415, 410-422	Langley Rd.	City Councilor	Convert from VC3 to VC2

08/18/2023

**Village Center Zoning** 

STREET NUMBER STREET NAME SUBMITTOR PROPOSED AMENDMENT
UPPER FALLS

		WABAN	
10-18	Annawan Rd.	Community Group	Add to MRT
1601	Beacon St.	City Councilor	Convert MRT to VC2
1765-1801	Beacon St.	Community Group	Add to MRT
1772-1818	Beacon St.	Community Group	Add to MRT
653-677	Chestnut St.	Community Group	Add to MRT
703	Chestnut St.	Community Group	Add to MRT
23, 33-71	Collins Rd.	Community Group	Add to MRT
28-150	Collins Rd.	Community Group	Add to MRT
9	Devonshire Rd.	Community Group	Add to MRT
39	Locke Rd.	Community Group	Add to MRT
14-28	Manitoba Rd.	Community Group	Add to MRT
194	Moffat Rd	Community Group	Add to MRT
12	Owaisa Rd.	Community Group	Add to MRT
134-184	Pine Ridge Rd.	Community Group	Add to MRT
137-197	Pine Ridge Rd.	Community Group	Add to MRT
5-15, 10-24	Southwick Rd.	Community Group	Add to MRT
28	Waban Ave.	Community Group	Add to MRT
29-53	Waban Ave.	Community Group	Add to MRT
47-77	Windsor Rd.	Community Group	Add to MRT
48-108	Windsor Rd.	Community Group	Add to MRT
389-425	Woodward St.	Community Group	Add to MRT
390-418	Woodward St.	Community Group	Add to MRT
52-100	Wyman St.	Community Group	Convert VC2 to VC3
52-70	Wyman St.	City Councilor	Convert VC2 to VC3
100	Wyman St.	City Councilor	Convert VC2 to VC3
	W	EST NEWTON	
8-38	Border St.	City Councilor	Convert from VC3 to VC2
93	Border St.	City Councilor	Add to VC2
405-413, 406	Cherry St.	Community Group	Add to MRT
1	Chestnut St. Rear	City Councilor	Convert from VC3 to VC2
10-12, 21-23	Columbus Pl.	Community Group	Add to MRT
15-33	Davis St.	City Councilor	Convert from VC3 to VC2
32-34	Dunstan St.	City Councilor	Convert from VC3 to VC2
68-80	Elm St.	Community Group	Add to MRT
60	Highland St.	Community Group	Add to MRT
60	Highland St.	City Councilor	Add to VC2
60	Highland St.	Community Group	Add to VC2
60	Highland St.	City Councilor	Add to VC3
12-24, 25	Kempton Pl.	City Councilor	Convert from VC3 to VC2
11-15	Lucas Ct.	City Councilor	Convert from VC3 to VC2
73-83	Oak Ave.	Community Group	Add to MRT
15	Spencer St.	City Councilor	Convert from VC3 to VC2
	•	•	

Thompsonville

88			
STREET NUMBER	STREET NAME	SUBMITTOR	PROPOSED AMENDMENT
521-527	Waltham St.	City Councilor	Convert from VC3 to VC2
1149-1197	Washington St.	City Councilor	Convert from VC3 to VC2
1203-1253, 1274-1296	Washington St.	City Councilor	Convert from VC3 to VC2
1298-1362, 1345-1397	Washington St.	City Councilor	Convert from VC3 to VC2
MassDOT ROW	Washington/I-90	Community Group	Add to VC3
978, 979-1003	Watertown St.	City Councilor	Convert from VC3 to VC2
102	Webster Park	Community Group	Add to MRT
15-19, 20-22	Webster Place	Community Group	Add to MRT
15	Webster St.	Community Group	Add to MRT
35, 67	Webster St.	Community Group	Add to MRT
115-157	Webster St.	Community Group	Add to MRT
166-182	Webster St.	City Councilor	Convert MRT to VC2
186	Webster St.	City Councilor	Add to VC3
200-216	Webster St.	City Councilor	Add to VC2
GENERAL COMMENTS			
Brae Burn & Woodland Go	lf		
Courses		Resident	Add golf courses to the VCOD
			Remove zoning proposals for non-
Nonantum, Four Corners,			MBTA VCs (Nonantum, Four
Upper Falls, Lower Falls,			Corners, Upper Falls, Lower Falls,
Thompsonville		Resident	Thompsonville);
			VCOD should include areas
Chestnut Hill, Eliot, Boston			around Woodland, Chestnut Hill,
College		Resident	Elliot and BC T stops
West Newton Hill, Chestnu	it		Add West Newton hill and
Hill		Resident	Chestnut Hill to VCOD
			Include area around Chestnut Hill
Chestnut Hill		Resident	T stop
Chestnut Hill, Boston			Include area around Chestnut
College		City Councilor	Hill/Boston College T stop
			There should be a gradual
			reduction of scale from Northland
Upper Falls		Community Group	project into the residential streets
108-110 Oak St.	Upper Falls	Community Group	Keep as a 2-story structure
1195-1209 and 1211-1213			Preserve historic buildings and
Chestnut St.	Upper Falls	Community Group	keep as 2 stories
Upper Falls		Community Group	Preserve Upper Falls Post Office
		, ,	Remove all VC3 except in certain
N/A		City Councilor	circumstances
N/A		Resident	Remove all VC3
			Step down from VC2 to VC1, not

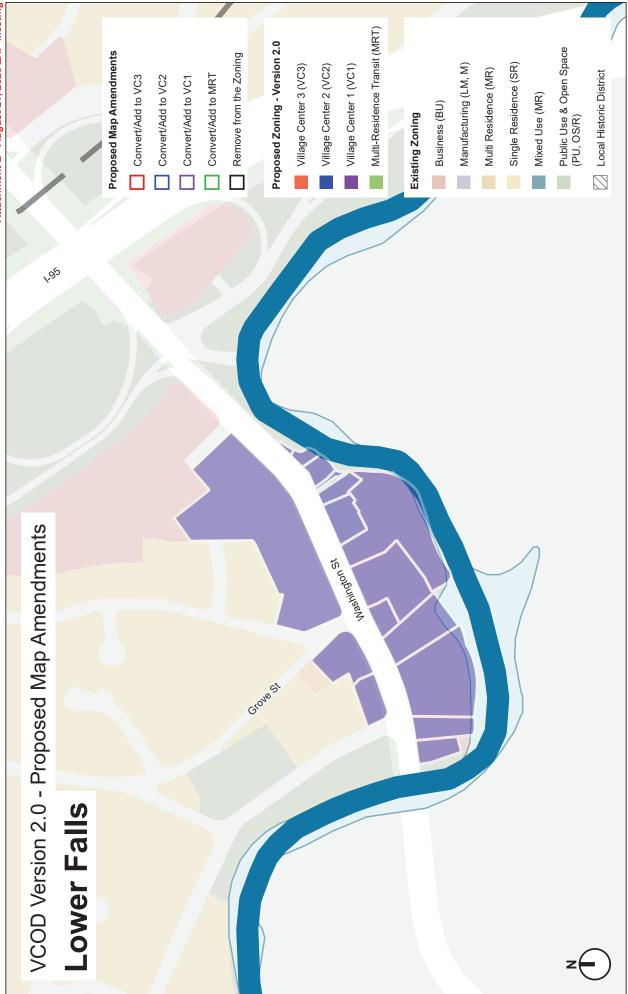
Resident

MRT

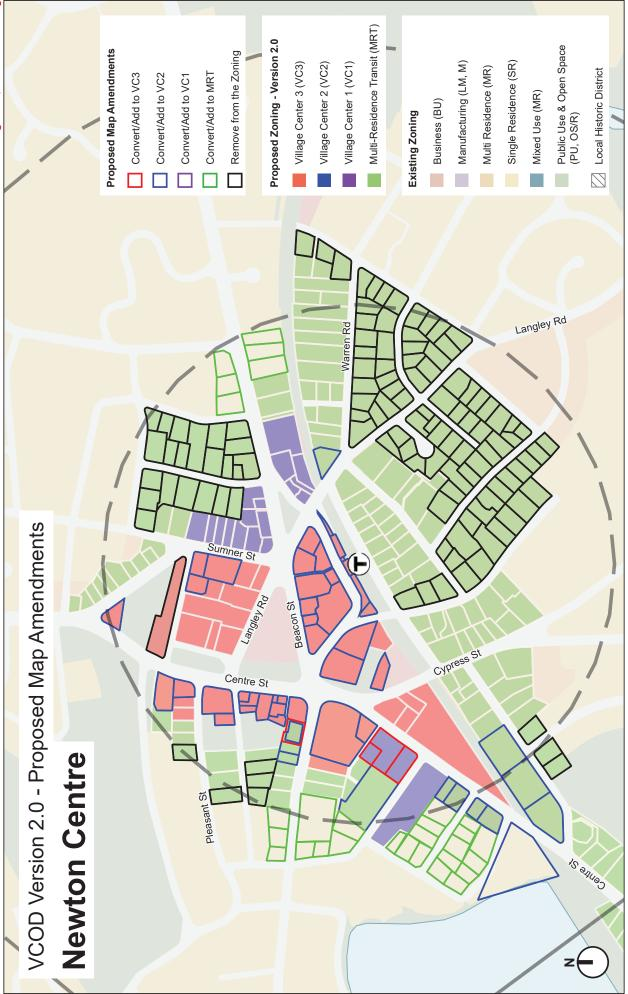
DISCLAIMER: The proposed map amendments represent the compilation of amendments submitted by members of the public and City Councilors

DISCLAIMER: The proposed map amendments represent the compilation of amendments submitted by members of the public and City Councilors

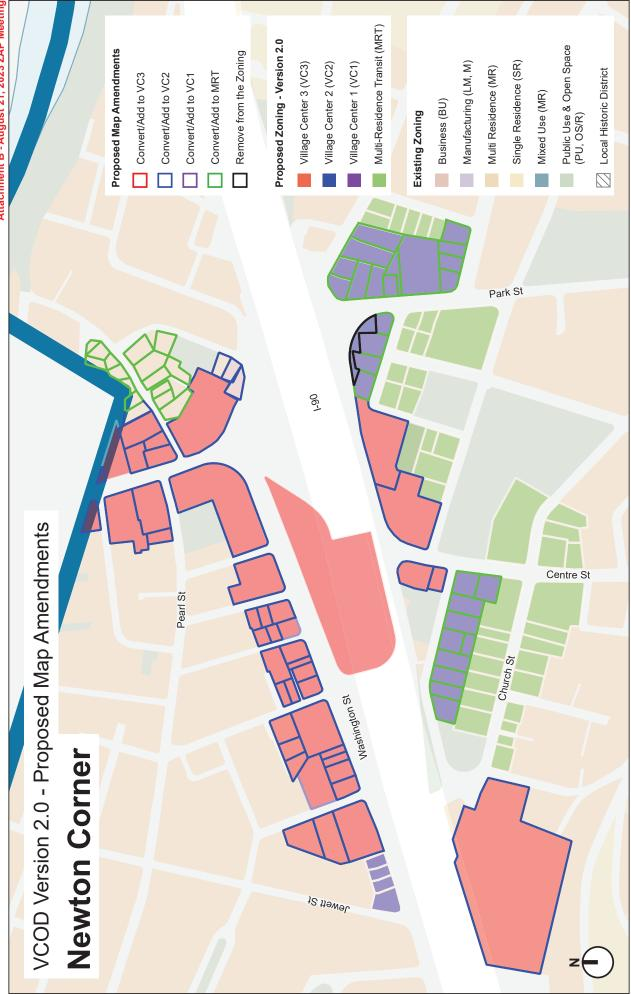
DISCLAIMER: The proposed map amendments represent the compilation of amendments submitted by members of the public and City Councilors



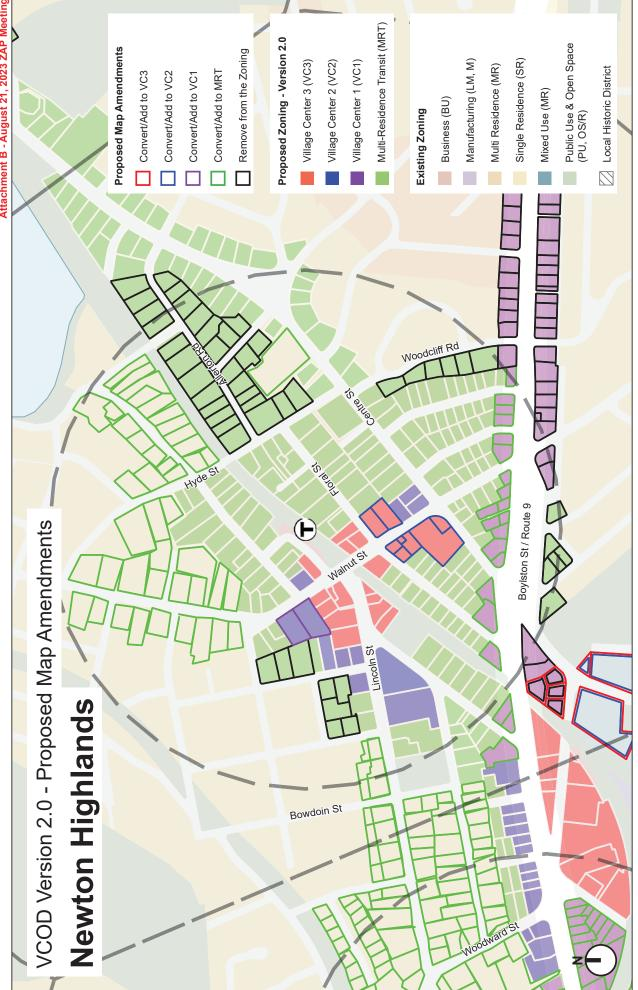
DISCLAIMER: The proposed map amendments represent the compilation of amendments submitted by members of the public and City Councilors



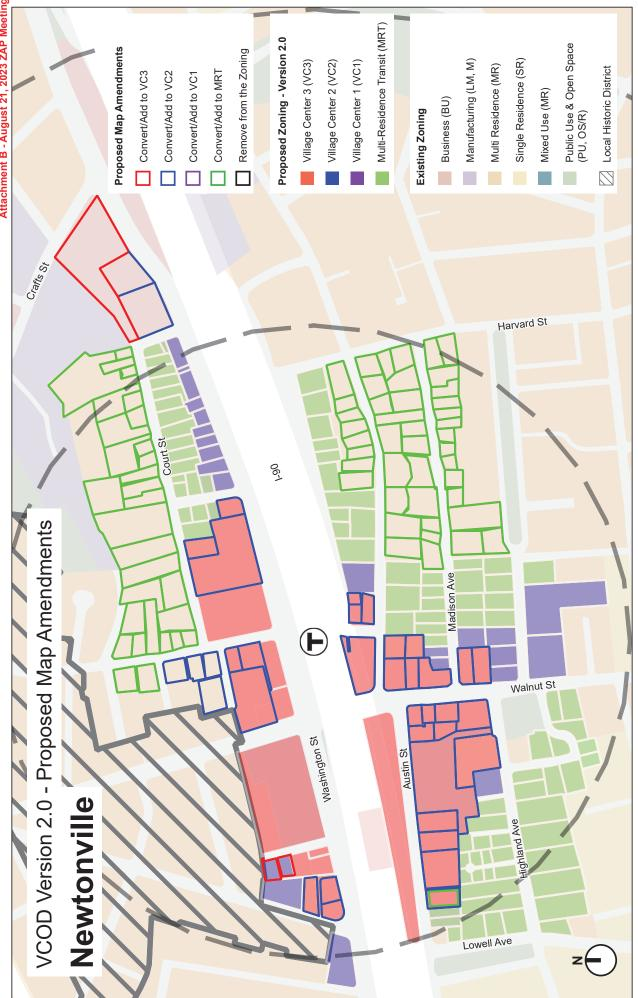
DISCLAIMER: The proposed map amendments represent the compilation of amendments submitted by members of the public and City Councilors



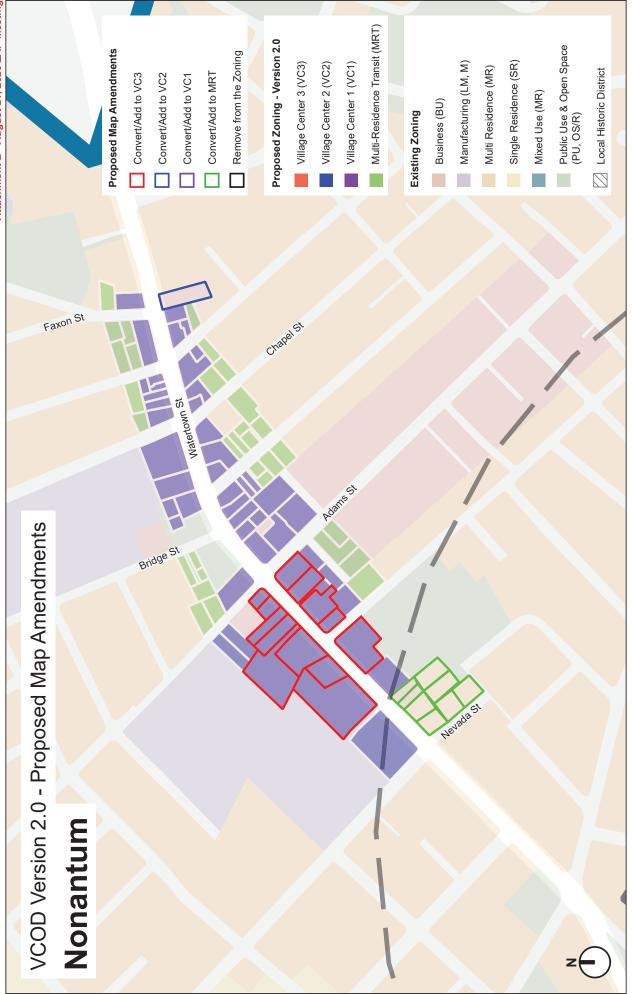
DISCLAIMER: The proposed map amendments represent the compilation of amendments submitted by members of the public and City Councilors



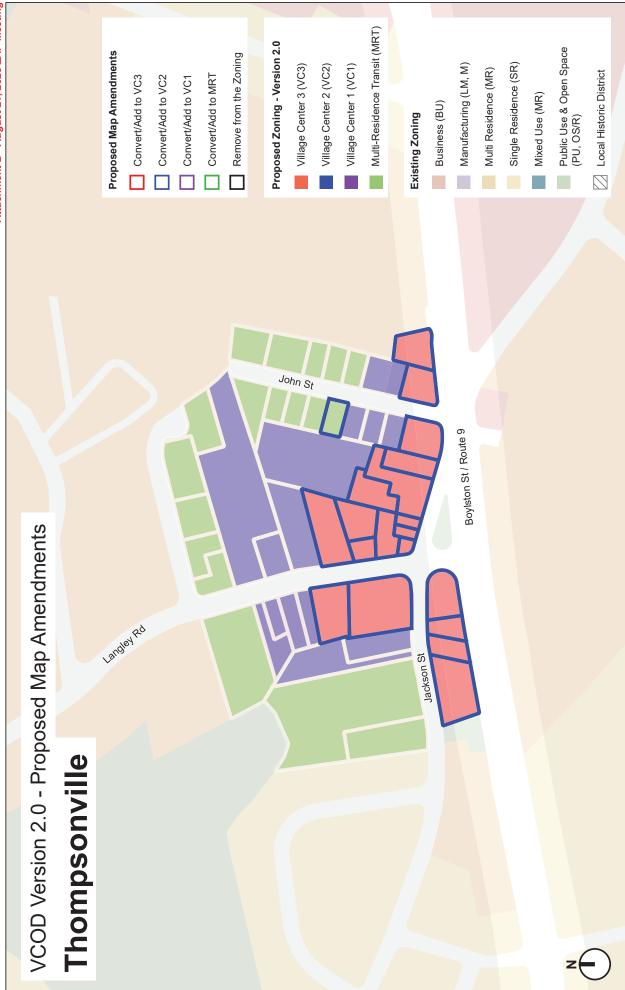
DISCLAIMER: The proposed map amendments represent the compilation of amendments submitted by members of the public and City Councilors



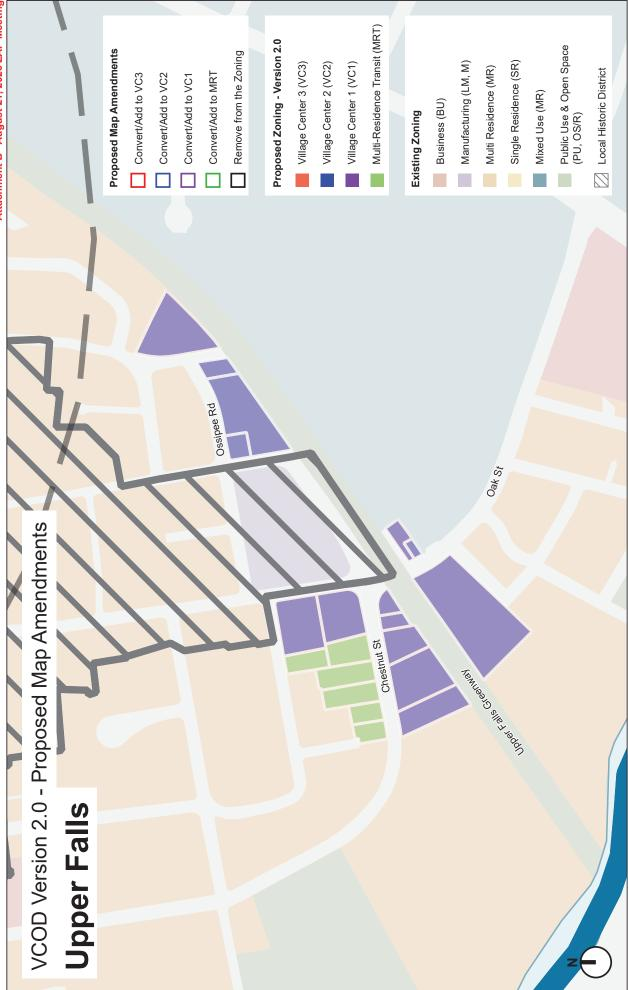
DISCLAIMER: The proposed map amendments represent the compilation of amendments submitted by members of the public and City Councilors



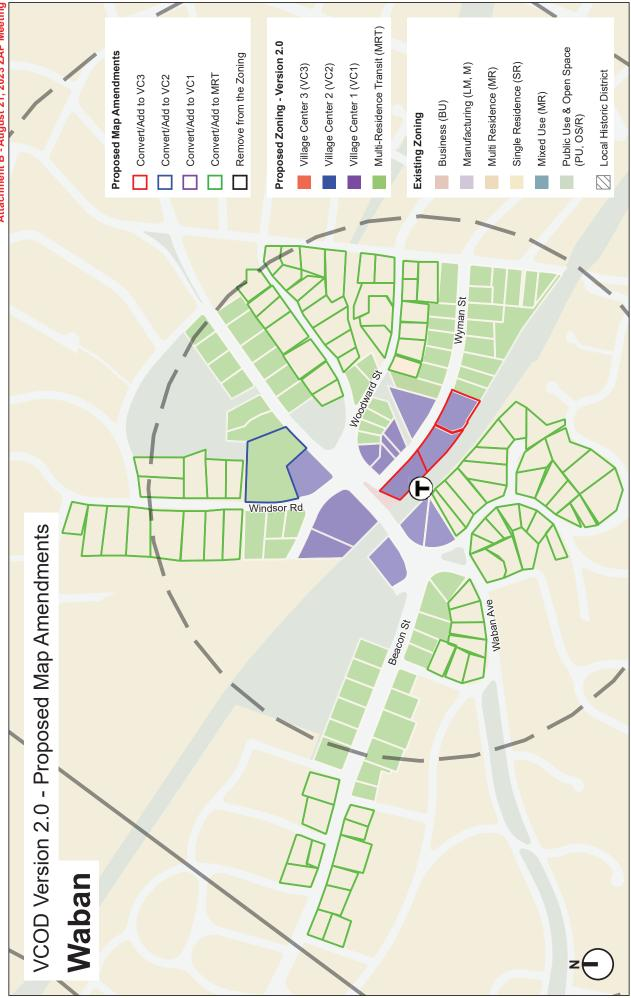
DISCLAIMER: The proposed map amendments represent the compilation of amendments submitted by members of the public and City Councilors



DISCLAIMER: The proposed map amendments represent the compilation of amendments submitted by members of the public and City Councilors



DISCLAIMER: The proposed map amendments represent the compilation of amendments submitted by members of the public and City Councilors



DISCLAIMER: The proposed map amendments represent the compilation of amendments submitted by members of the public and City Councilors

DISCLAIMER: The proposed map amendments represent the compilation of amendments submitted by members of the public and City Councilors

2022-2023 City of Newton

# Memorandum

E WTO A

**To:** Barney S. Heath, Director of Planning and Development;

Jennifer Caira, Deputy Director

From: Councilor Pam Wright

**Re:** Amendments to VCOD maps

**Date:** August 11, 2023

### **Change from VC3 to VC2**

Village	Number	Street
Auburndale	305-307	AUBURN ST
Auburndale	309-315	AUBURN ST
Auburndale	319	AUBURN ST
Auburndale	327-349	AUBURN ST
Auburndale	451	LEXINGTON ST
Auburndale	278	MELROSE ST
Auburndale	280-282	MELROSE ST
Auburndale	284	MELROSE ST
Auburndale	286	MELROSE ST
Newton Corner	12	Avon Pl
Newton Corner	6477 sf lot	Avon Pl
Newton Corner	249	CENTRE ST
Newton Corner	258	CENTRE ST
Newton Corner	259	CENTRE ST
Newton Corner	261-275	CENTRE ST
Newton Corner	264	CENTRE ST
Newton Corner	270-276	CENTRE ST
Newton Corner	280-292	CENTRE ST
Newton Corner	283-291	CENTRE ST
Newton Corner	400	CENTRE ST
Newton Corner	427-443	CENTRE ST
Newton Corner	430	CENTRE ST

Newton Corner	447	CENTRE ST
Newton Corner	31	CHANNING ST
Newton Corner	32	CHANNING ST
Newton Corner	34	CHANNING ST
Newton Corner	276	CHURCH ST
Newton Corner	278	CHURCH ST
Newton Corner	65	JEFFERSON ST
Newton Corner	65	JEFFERSON ST
Newton Corner	21-23	PEABODY ST
Newton Corner	25-27	PEABODY ST
Newton Corner	19	Pearl
Newton Corner	42	THORNTON ST
Newton Corner	44	THORNTON ST
Newton Corner	9975 sf lot	THORNTON ST
Newton Corner	235-241	WASHINGTON ST
Newton Corner	303-321	WASHINGTON ST
Newton Corner	323-333	WASHINGTON ST
Newton Corner	337	WASHINGTON ST
Newton Corner	341-349	WASHINGTON ST
Newton Corner	351	WASHINGTON ST
Newton Corner	355	WASHINGTON ST
Newton Corner	361-363	WASHINGTON ST
Newton Corner	371	WASHINGTON ST
Newton Corner	399-403	WASHINGTON ST
Newton Corner	405-409	WASHINGTON ST
Newton Corner	431	WASHINGTON ST
Newton Corner	part of 405 Wash	WASHINGTON ST
Newton Corner	part of 405 Wash	WASHINGTON ST
Newton Centre	776	BEACON ST
Newton Centre	780	BEACON ST
Newton Centre	790-794	BEACON ST
Newton Centre	796	BEACON ST
Newton Centre	808	BEACON ST
Newton Centre	left of 848	BEACON ST
Newton Centre	1148	CENTRE ST
Newton Centre	1179-1181	CENTRE ST
Newton Centre	1185-1197	CENTRE ST
Newton Centre	1199-1217	CENTRE ST

Newton Centre	1221-1227	CENTRE ST
Newton Centre	1229-1235	CENTRE ST
Newton Centre	1239-1243	CENTRE ST
Newton Centre	1247-1249	CENTRE ST
Newton Centre	1251-1253	CENTRE ST
Newton Centre	1253-1257	CENTRE ST
Newton Centre	1261-1269	CENTRE ST
Newton Centre	1280	CENTRE ST
Newton Centre	1294	CENTRE ST
Newton Centre	1296-1298	CENTRE ST
Newton Centre	1299	CENTRE ST
Newton Centre	1301	CENTRE ST
Newton Centre	1255	CENTRE ST
Newton Centre	17-31	HERRICK RD
Newton Centre	17-31	HERRICK RD
Newton Centre	47-61	LANGLEY RD
Newton Centre	12	LYMAN ST
Newton Centre	14	LYMAN ST
Newton Centre	12	PELHAM ST
Newton Centre	17	PELHAM ST
Newton Centre	191	SUMNER ST
Newton Centre	195	SUMNER ST
Newton Centre	49-63	UNION ST
Newton Centre	50	UNION ST
Newton Centre	65-73	UNION ST
Newton Centre	70	UNION ST
Newton Centre	93-105	UNION ST
Newton Centre	49	UNION ST
Newton Centre	50	UNION ST
Newton Centre	65	UNION ST
Newton Centre	70	UNION ST
Newton Centre	93	UNION ST
Newton Centre	360 sf lot	UNION ST
Newton Centre	1400 sf lot	UNION ST
Newton Centre	3060 sf lot	UNION ST
Newton Centre	3300 sf lot	UNION ST
Newtonville	12	AUSTIN ST
Newtonville	28	AUSTIN ST
Newtonville	40	AUSTIN ST
Newtonville	46-48	AUSTIN ST

Newtonville	60	AUSTIN ST
Newtonville	66-68	AUSTIN ST
Newtonville	74	BOWERS ST
Newtonville	80-86	BOWERS ST
Newtonville	107	Central
Newtonville	119	Central
Newtonville	90	COURT ST
Newtonville	19	HIGHLAND AVE
Newtonville	162	LOWELL AVE
Newtonville	304	NEWTONVILLE AVE
Newtonville	439	NEWTONVILLE AVE
Newtonville	454	NEWTONVILLE AVE
Newtonville	456	NEWTONVILLE AVE
Newtonville	246-254	WALNUT ST
Newtonville	288	WALNUT ST
Newtonville	303	WALNUT ST
Newtonville	304-306	WALNUT ST
Newtonville	305	WALNUT ST
Newtonville	308-322	WALNUT ST
Newtonville	309-321	WALNUT ST
Newtonville	323-335	WALNUT ST
Newtonville	324	WALNUT ST
Newtonville	330-334	WALNUT ST
Newtonville	309R	WALNUT ST
Newtonville	743	WASHINGTON ST
Newtonville	773	WASHINGTON ST
Newtonville	899	WASHINGTON ST
Newtonville	911	WASHINGTON ST
Thompsonville	325	BOYLSTON ST
Thompsonville	327	BOYLSTON ST
Thompsonville	335-339	BOYLSTON ST
Thompsonville	345	BOYLSTON ST
Thompsonville	373-375	BOYLSTON ST
Thompsonville	379	BOYLSTON ST
Thompsonville	383-387	BOYLSTON ST
Thompsonville	1	JACKSON ST
Thompsonville	7	JACKSON ST
Thompsonville	13	JACKSON ST
Thompsonville	15	JACKSON ST
Thompsonville	17	JACKSON ST

Thompsonville	21	JACKSON ST
Thompsonville	30-34	JACKSON ST
Thompsonville	31	JACKSON ST
Thompsonville	405	LANGLEY RD
Thompsonville	412	LANGLEY RD
Thompsonville	415	LANGLEY RD
Thompsonville	416	LANGLEY RD
Thompsonville	418	LANGLEY RD
Thompsonville	422	LANGLEY RD
West Newton	8	BORDER ST
West Newton	24	BORDER ST
West Newton	30	BORDER ST
West Newton	38	BORDER ST
West Newton	1	CHESTNUT ST REAR
West Newton	12	DAVIS CT
West Newton	15	DAVIS ST
West Newton	19-21	DAVIS ST
West Newton	23	DAVIS ST
West Newton	31	DAVIS ST
West Newton	33	DAVIS ST
West Newton	32	DUNSTAN ST
West Newton	34	DUNSTAN ST
West Newton	12	KEMPTON PL
West Newton	18	KEMPTON PL
West Newton	24	KEMPTON PL
West Newton	25	KEMPTON PL
West Newton	15	Lucas Ct
West Newton	11	Lucas Ct
West Newton	15	Spencer St
West Newton	521	WALTHAM ST
West Newton	527	WALTHAM ST
West Newton	1149	WASHINGTON ST
West Newton	1151	WASHINGTON ST
West Newton	1157	WASHINGTON ST
West Newton	1169	WASHINGTON ST
West Newton	1171-1173	WASHINGTON ST
West Newton	1179	WASHINGTON ST
West Newton	1185	WASHINGTON ST
West Newton	1191	WASHINGTON ST
West Newton	1197	WASHINGTON ST

West Newton	1203	WASHINGTON ST
West Newton	1211	WASHINGTON ST
West Newton	1213-1215	WASHINGTON ST
West Newton	1221	WASHINGTON ST
West Newton	1229	WASHINGTON ST
West Newton	1235	WASHINGTON ST
West Newton	1239-1247	WASHINGTON ST
West Newton	1253	WASHINGTON ST
West Newton	1274-1284	WASHINGTON ST
West Newton	1286-1294	WASHINGTON ST
West Newton	1296	WASHINGTON ST
West Newton	1298-1308	WASHINGTON ST
West Newton	1314	WASHINGTON ST
West Newton	1326	WASHINGTON ST
West Newton	1345-1355	WASHINGTON ST
West Newton	1357-1369	WASHINGTON ST
West Newton	1362	WASHINGTON ST
West Newton	1371-1379	WASHINGTON ST
West Newton	1381	WASHINGTON ST
West Newton	1385-1389	WASHINGTON ST
West Newton	1391-1397	WASHINGTON ST
West Newton	978	WATERTOWN ST
West Newton	979	WATERTOWN ST
West Newton	989-1003	WATERTOWN ST

### Add lot as VC3

West Newton	60	Highland St	

# Change depth of VC3: up to 100' from Washington St then VC2

Newtonville	787	WASHINGTON ST
Newtonville	793-821	WASHINGTON ST
Newtonville	823-833	WASHINGTON ST
Newtonville	839-853	WASHINGTON ST
Newtonville	885	WASHINGTON ST
Newtonville	891-897	WASHINGTON ST

2022-2023 City of Newton

# **Memorandum**



**To:** Barney S. Heath, Director of Planning and Development;

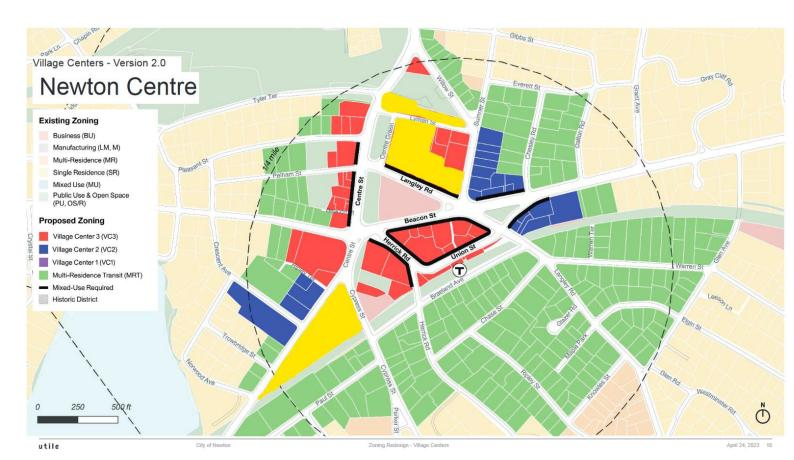
Jennifer Caira, Deputy Director

From: Councilor Pam Wright

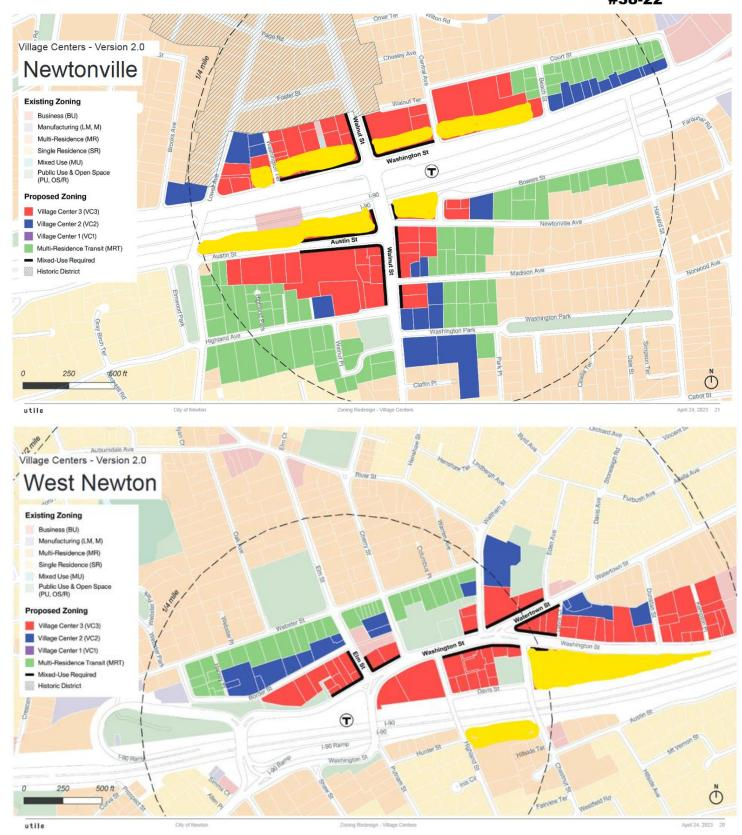
Re: Amendments to VCOD maps updated

**Date:** August 18, 2023

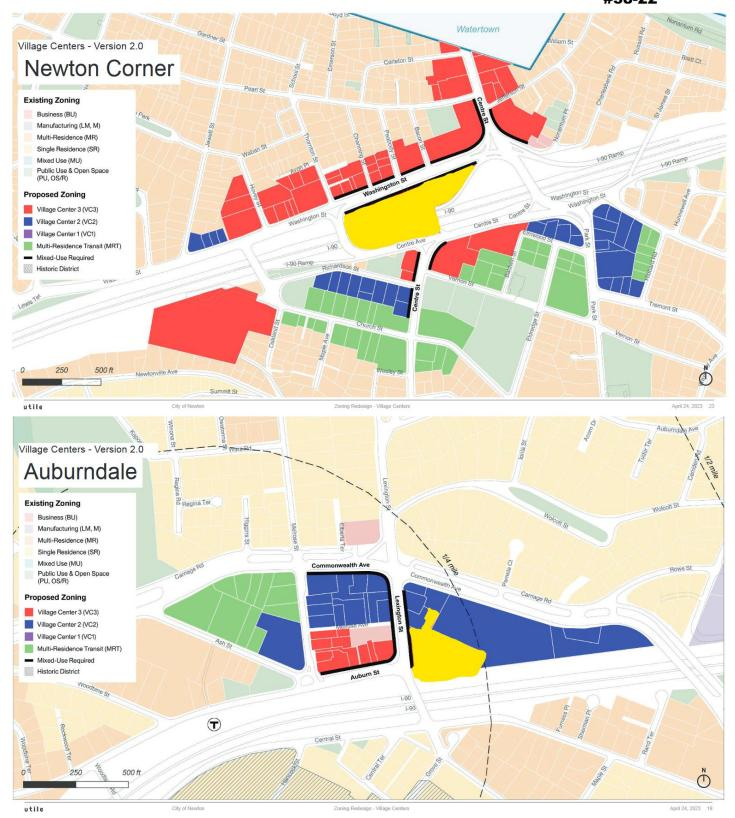
I believe we are to discuss the maps lot by lot and I want to include visual maps in my recommendations. I also accidentally excluded Newton Highlands. Yellow areas are the only recommended VC3. All other VC3 (in red) should change to VC2 (blue). My initial list may have excluded a few lots.



#38-22 #38-22



#38-22 #38-22





## **Change from VC3 to VC2**

Village	Number	Street
Auburndale	305-307	AUBURN ST
Auburndale	309-315	AUBURN ST
Auburndale	319	AUBURN ST
Auburndale	327-349	AUBURN ST
Auburndale	450	LEXINGTON ST
Auburndale	453	LEXINGTON ST
Auburndale	278	MELROSE ST
Auburndale	280-282	MELROSE ST
Auburndale	284	MELROSE ST
Auburndale	286	MELROSE ST
Eliot St T	SBL: 51026 0007A	RAMSDELL ST
Newton Centre	776	BEACON ST
Newton Centre	780	BEACON ST
Newton Centre	790-794	BEACON ST
Newton Centre	796	BEACON ST

Newton Centre	808	BEACON ST
Newton Centre	848L	BEACON ST
Newton Centre	1148	CENTRE ST
Newton Centre	1179-1181	CENTRE ST
Newton Centre	1185-1197	CENTRE ST
Newton Centre	1199-1217	CENTRE ST
Newton Centre	1221-1227	CENTRE ST
Newton Centre	1229-1235	CENTRE ST
Newton Centre	1239-1243	CENTRE ST
Newton Centre	1247-1249	CENTRE ST
Newton Centre	1251-1253	CENTRE ST
Newton Centre	1253-1257	CENTRE ST
Newton Centre	1255	CENTRE ST
Newton Centre	1261-1269	CENTRE ST
Newton Centre	1280	CENTRE ST
Newton Centre	1294	CENTRE ST
Newton Centre	1296-1298	CENTRE ST
Newton Centre	1299	CENTRE ST
Newton Centre	1301	CENTRE ST
Newton Centre	17-31	HERRICK RD
Newton Centre	39	HERRICK RD
Newton Centre	47-61	LANGLEY RD
Newton Centre	14-Dec	LYMAN ST
Newton Centre	14R	LYMAN ST
Newton Centre	12	PELHAM ST
Newton Centre	17	PELHAM ST
Newton Centre	191	SUMNER ST
Newton Centre	195	SUMNER ST
Newton Centre	360 sf lot	UNION ST
Newton Centre	1400 sf lot	UNION ST
Newton Centre	3060 sf lot	UNION ST
Newton Centre	3300 sf lot	UNION ST

Newton Centre	49-63	UNION ST
Newton Centre	50	UNION ST
Newton Centre	65-73	UNION ST
Newton Centre	70	UNION ST
Newton Centre	93-105	UNION ST
Newton Corner	6477 sf LOT	AVON PL
Newton Corner	12	AVON PL
Newton Corner	249	CENTRE ST
Newton Corner	258	CENTRE ST
Newton Corner	259	CENTRE ST
Newton Corner	261-275	CENTRE ST
Newton Corner	268	CENTRE ST
Newton Corner	270-276	CENTRE ST
Newton Corner	280-292	CENTRE ST
Newton Corner	283-291	CENTRE ST
Newton Corner	400	CENTRE ST
Newton Corner	427-443	CENTRE ST
Newton Corner	430	CENTRE ST
Newton Corner	447	CENTRE ST
Newton Corner	31	CHANNING ST
Newton Corner	32	CHANNING ST
Newton Corner	34	CHANNING ST
Newton Corner	276	CHURCH ST
Newton Corner	278	CHURCH ST
Newton Corner	65	JEFFERSON ST
Newton Corner	65	JEFFERSON ST
Newton Corner	21-23	PEABODY ST
Newton Corner	25-27	PEABODY ST
Newton Corner	19	PEARL ST
Newton Corner	42	THORNTON ST
Newton Corner	44	THORNTON ST
Newton Corner	next to 371 Washington	THORNTON ST

Newton Corner	235-241	WASHINGTON ST
Newton Corner	303-321	WASHINGTON ST
Newton Corner	323-333	WASHINGTON ST
Newton Corner	337	WASHINGTON ST
Newton Corner	341-349	WASHINGTON ST
Newton Corner	351	WASHINGTON ST
Newton Corner	355	WASHINGTON ST
Newton Corner	361-363	WASHINGTON ST
Newton Corner	371	WASHINGTON ST
Newton Corner	399-403	WASHINGTON ST
Newton Corner	405-409	WASHINGTON ST
Newton Corner	431	WASHINGTON ST
Newton Corner	next to 371	WASHINGTON ST
Newton Corner	next to 405	WASHINGTON ST
Newton Highlands	1637	CENTRE ST
Newton Highlands	49	FLORAL ST
Newton Highlands	49	FLORAL ST
Newton Highlands	72	FLORAL ST
Newton Highlands	8-Feb	HARTFORD ST
Newton Highlands	16-20	LINCOLN ST
Newton Highlands	22-32	LINCOLN ST
Newton Highlands	23-33	LINCOLN ST
Newton Highlands	21-Mar	LINCOLN ST
Newton Highlands	35-41	LINCOLN ST
Newton Highlands	14-Apr	LINCOLN ST
Newton Highlands	1149	WALNUT ST
Newton Highlands	1151	WALNUT ST
Newton Highlands	1153-1159	WALNUT ST
Newton Highlands	1156-1160	WALNUT ST
Newton Highlands	1170-1176	WALNUT ST
Newton Highlands	1173-1177	WALNUT ST
Newton Highlands	1181-1189	WALNUT ST

Newton Highlands	1186	WALNUT ST
Newton Highlands	1191	WALNUT ST
Newton Highlands	1193	WALNUT ST
Newton Highlands	1194	WALNUT ST
Newton Highlands	1197-1203	WALNUT ST
Newtonville	12	AUSTIN ST
Newtonville	28	AUSTIN ST
Newtonville	40	AUSTIN ST
Newtonville	46-48	AUSTIN ST
Newtonville	60	AUSTIN ST
Newtonville	66-68	AUSTIN ST
Newtonville	74	BOWERS ST
Newtonville	80-86	BOWERS ST
Newtonville	107	CENTRAL ST
Newtonville	119	CENTRAL ST
Newtonville	90	COURT ST
Newtonville	19	HIGHLAND AVE
Newtonville	162	LOWELL AVE
Newtonville	304	NEWTONVILLE AVE
Newtonville	439	NEWTONVILLE AVE
Newtonville	454	NEWTONVILLE AVE
Newtonville	456	NEWTONVILLE AVE
Newtonville	246-254	WALNUT ST
Newtonville	288	WALNUT ST
Newtonville	303	WALNUT ST
Newtonville	304-306	WALNUT ST
Newtonville	305	WALNUT ST
Newtonville	308-322	WALNUT ST
Newtonville	309-321	WALNUT ST
Newtonville	309R	WALNUT ST
Newtonville	323-335	WALNUT ST
Newtonville	324	WALNUT ST

Newtonville	330-334	WALNUT ST
Newtonville	743	WASHINGTON ST
Newtonville	899	WASHINGTON ST
Newtonville	911	WASHINGTON ST
Thompsonville	325	BOYLSTON ST
Thompsonville	327	BOYLSTON ST
Thompsonville	335-339	BOYLSTON ST
Thompsonville	345	BOYLSTON ST
Thompsonville	373-375	BOYLSTON ST
Thompsonville	379	BOYLSTON ST
Thompsonville	383-387	BOYLSTON ST
Thompsonville	1	JACKSON ST
Thompsonville	13	JACKSON ST
Thompsonville	15	JACKSON ST
Thompsonville	17	JACKSON ST
Thompsonville	21	JACKSON ST
Thompsonville	30-34	JACKSON ST
Thompsonville	31	JACKSON ST
Thompsonville	7	JACKSON ST
Thompsonville	405	LANGLEY RD
Thompsonville	412	LANGLEY RD
Thompsonville	415	LANGLEY RD
Thompsonville	416	LANGLEY RD
Thompsonville	418	LANGLEY RD
Thompsonville	422	LANGLEY RD
West Newton	24	BORDER ST
West Newton	30	BORDER ST
West Newton	38	BORDER ST
West Newton	8	BORDER ST
West Newton	1	CHESTNUT ST REAR
West Newton	12	DAVIS CT
West Newton	15	DAVIS ST

West Newton	19-21	DAVIS ST
West Newton	23	DAVIS ST
West Newton	31	DAVIS ST
West Newton	33	DAVIS ST
West Newton	32	DUNSTAN ST
West Newton	34	DUNSTAN ST
West Newton	12	KEMPTON PL
West Newton	18	KEMPTON PL
West Newton	24	KEMPTON PL
West Newton	25	KEMPTON PL
West Newton	5	LUCAS CT
West Newton	11	LUCAS CT
West Newton	15	SPENCER ST
West Newton	521	WALTHAM ST
West Newton	527	WALTHAM ST
West Newton	1149	WASHINGTON ST
		WASHINGTON ST
West Newton	1151	WASHINGTON ST
West Newton	1157	
West Newton	1169	WASHINGTON ST
West Newton	1171-1173	WASHINGTON ST
West Newton	1179	WASHINGTON ST
West Newton	1185	WASHINGTON ST
West Newton	1191	WASHINGTON ST
West Newton	1197	WASHINGTON ST
West Newton	1203	WASHINGTON ST
West Newton	1211	WASHINGTON ST
West Newton	1213-1215	WASHINGTON ST
West Newton	1221	WASHINGTON ST
West Newton	1229	WASHINGTON ST
West Newton	1235	WASHINGTON ST
West Newton	1239-1247	WASHINGTON ST
West Newton	1253	WASHINGTON ST

West Newton         1274-1284         WASHINGTON ST           West Newton         1286-1294         WASHINGTON ST           West Newton         1296         WASHINGTON ST           West Newton         1298-1308         WASHINGTON ST           West Newton         1314         WASHINGTON ST           West Newton         1326         WASHINGTON ST           West Newton         1357-1355         WASHINGTON ST           West Newton         1362         WASHINGTON ST           West Newton         1371-1379         WASHINGTON ST           West Newton         1381         WASHINGTON ST           West Newton         1385-1389         WASHINGTON ST           West Newton         1391-1397         WASHINGTON ST           West Newton         1391-1397         WASHINGTON ST           West Newton         978         WATERTOWN ST
West Newton         1296         WASHINGTON ST           West Newton         1298-1308         WASHINGTON ST           West Newton         1314         WASHINGTON ST           West Newton         1326         WASHINGTON ST           West Newton         1345-1355         WASHINGTON ST           West Newton         1357-1369         WASHINGTON ST           West Newton         1362         WASHINGTON ST           West Newton         1371-1379         WASHINGTON ST           West Newton         1381         WASHINGTON ST           West Newton         1385-1389         WASHINGTON ST           West Newton         1391-1397         WASHINGTON ST
West Newton         1298-1308         WASHINGTON ST           West Newton         1314         WASHINGTON ST           West Newton         1326         WASHINGTON ST           West Newton         1345-1355         WASHINGTON ST           West Newton         1357-1369         WASHINGTON ST           West Newton         1362         WASHINGTON ST           West Newton         1371-1379         WASHINGTON ST           West Newton         1381         WASHINGTON ST           West Newton         1385-1389         WASHINGTON ST           West Newton         1391-1397         WASHINGTON ST
West Newton         1314         WASHINGTON ST           West Newton         1326         WASHINGTON ST           West Newton         1345-1355         WASHINGTON ST           West Newton         1357-1369         WASHINGTON ST           West Newton         1362         WASHINGTON ST           West Newton         1371-1379         WASHINGTON ST           West Newton         1381         WASHINGTON ST           West Newton         1385-1389         WASHINGTON ST           West Newton         1391-1397         WASHINGTON ST
West Newton         1326         WASHINGTON ST           West Newton         1345-1355         WASHINGTON ST           West Newton         1357-1369         WASHINGTON ST           West Newton         1362         WASHINGTON ST           West Newton         1371-1379         WASHINGTON ST           West Newton         1381         WASHINGTON ST           West Newton         1385-1389         WASHINGTON ST           West Newton         1391-1397         WASHINGTON ST
West Newton         1345-1355         WASHINGTON ST           West Newton         1357-1369         WASHINGTON ST           West Newton         1362         WASHINGTON ST           West Newton         1371-1379         WASHINGTON ST           West Newton         1381         WASHINGTON ST           West Newton         1385-1389         WASHINGTON ST           West Newton         1391-1397         WASHINGTON ST
West Newton1357-1369WASHINGTON STWest Newton1362WASHINGTON STWest Newton1371-1379WASHINGTON STWest Newton1381WASHINGTON STWest Newton1385-1389WASHINGTON STWest Newton1391-1397WASHINGTON ST
West Newton1362WASHINGTON STWest Newton1371-1379WASHINGTON STWest Newton1381WASHINGTON STWest Newton1385-1389WASHINGTON STWest Newton1391-1397WASHINGTON ST
West Newton1371-1379WASHINGTON STWest Newton1381WASHINGTON STWest Newton1385-1389WASHINGTON STWest Newton1391-1397WASHINGTON ST
West Newton 1381 WASHINGTON ST  West Newton 1385-1389 WASHINGTON ST  West Newton 1391-1397 WASHINGTON ST
West Newton 1385-1389 WASHINGTON ST  West Newton 1391-1397 WASHINGTON ST
West Newton 1391-1397 WASHINGTON ST
West Newton 978 WATERTOWN ST
West Newton 979 WATERTOWN ST
West Newton 989-1003 WATERTOWN ST

# Add lot as VC3 – only section that runs between Highland and Chestnut. This lot is over 30,000 sf and will be by special permit.

West Newton	60	Highland St	
-------------	----	-------------	--

## Change depth of VC3: up to 100' from Washington St then VC2

Newtonville	787	WASHINGTON ST
Newtonville	793-821	WASHINGTON ST
Newtonville	823-833	WASHINGTON ST
Newtonville	839-853	WASHINGTON ST
Newtonville	885	WASHINGTON ST
Newtonville	891-897	WASHINGTON ST

#### Keep as VC3

Auburndale	271-283	AUBURN ST
Auburndale	287-289	AUBURN ST

Eliot St T	926	BOYLSTON ST
Eliot St T	940	BOYLSTON ST
Eliot St T	950	BOYLSTON ST
Eliot St T	960	BOYLSTON ST
Eliot St T	978	BOYLSTON ST
Eliot St T	980	BOYLSTON ST
Eliot St T	14	ELLIOT ST
Eliot St T	26	ELLIOT ST
Eliot St T	38	RAMSDELL ST
Eliot St T	38R	RAMSDELL ST
Eliot St T	56	RAMSDELL ST
Newton Centre	37600 sf lot	CENTRE ST
Newton Centre	1188	CENTRE ST
Newton Centre	1196	CENTRE ST
Newton Centre	1310	CENTRE ST
Newton Centre	1314	CENTRE ST
Newton Centre	1330-1340	CENTRE ST
Newton Centre	15	CYPRESS ST
Newton Centre	10	LANGLEY RD
Newton Centre	22-28	LANGLEY RD
Newton Centre	30-34	LANGLEY RD
Newton Centre	36-46	LANGLEY RD
Newton Centre	209-213	SUMNER ST
Newton Corner	296-334	WASHINGTON ST
Newtonville	33-41	AUSTIN ST
Newtonville	773	WASHINGTON ST
Newtonville	787	WASHINGTON ST
Newtonville	793-821	WASHINGTON ST
Newtonville	823-833	WASHINGTON ST
Newtonville	839-853	WASHINGTON ST
Newtonville	885	WASHINGTON ST
Newtonville	891-897	WASHINGTON ST

West Newton	24	CHESTNUT ST REAR
West Newton	1180	WASHINGTON ST
West Newton	1200	WASHINGTON ST
West Newton	1210-1230	WASHINGTON ST
West Newton	1236	WASHINGTON ST
West Newton	1250	WASHINGTON ST

Hi,

In the regards to fairness and equity as we apply zoning changes across the city I would like to suggest adding MRT zoning in the ½ mile of the Boston College T stop. This is also in hopes of avoiding situations like the recent Special Permit for 71 Commonweath ave where a development of 5 very large units with 3.2 parking ratio will be built.

I'm still not clear why this transit node was not included in the MRT district. I understand that some of the lots are owned by Boston College but as I went thru the Assessor's data base many are not. Some examples- 37, 41,51, 53, 71 and 86 Comm ave are MR1, 85-103 Comm ave are SR2 and 27-29 Com ave MR2.

Also, a few months ago we discussed uses in Nonantum village center VCOD to not allow auto body shops. Is this the recommendation from Planning? Thank you.

Maria Scibelli Greenberg (she/her) Newton Ward 1 City Councilor

#### Ideas for changes to the map based on a meeting with Alison Leary and Maria Greenberg.

#### Legend

- In the areas that are filled in with a darker color no change is proposed.
- Green border/pale yellow fill potential areas for MRT
- Red border / pale red fill potential area for VC3
- Blue border/ pale blue fill potential area for VC2
- Green outline / pale blue or pale red inside On current maps they are MRT but could be VC2 or VC3.
- Blue outline / pale red inside -- On current maps they are VC2 but could be VC3.
- Red outline / pale blue inside -- On current maps they are VC3 but could be VC2.

#### Newton Highlands / Eliot T / Rt. 9



#### **Detail of above image:**

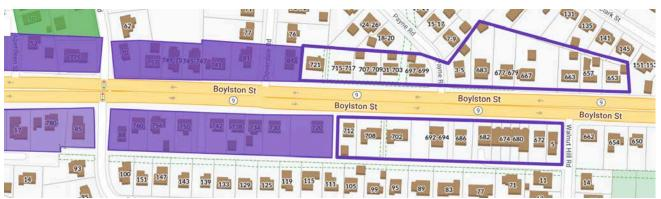
- Additional MRT to connect Newton Highlands to Eliot.
- There are many large Victorians on both Lincoln and Erie.
- Right next to Eliot are three lots owned by the same person. That's why the MRT goes up Harrison.



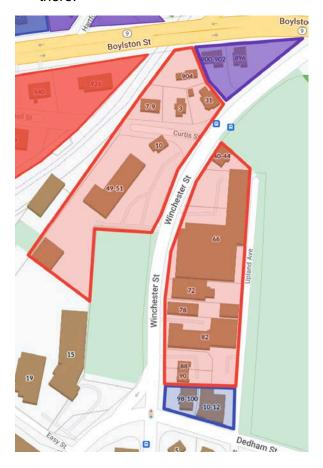
• Additional MRT down Walnut and Lake Ave. as they are so close to the T. There is an entrance to the T on Hyde St. so these lots are very close to transit.



• The section of VC1 that is not filled in with purple is hardly a walkable area.



- An area that could have more VC3. Especially on the west side of Winchester St. large underused lot with a 2 story building. About 1/3 mile from T.
- The VC3 extends to Rt. 9 because that lot has same owner as one on Winchester St. Could access from there.



#### **Auburndale**

- The area for more VC2 on the left side of this map currently has Newton Housing Authority buildings. In future may want to do more.
- Star market and parking area could have more height, especially near the Pike



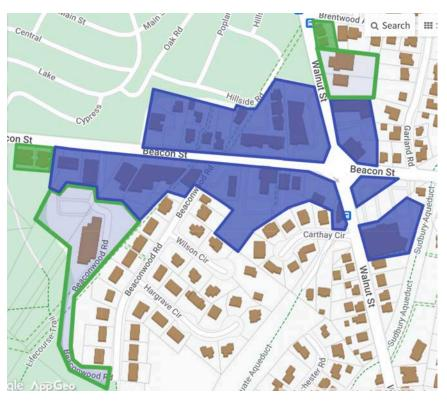
#### Waban

- The Windsor Club could be VC3. It may never change but if it does it should allow taller buildings.
- Waban should have some VC3.
- The MBTA parking lot and the two housing authority lots would be a good place for VC3.



#### **Four Corners**

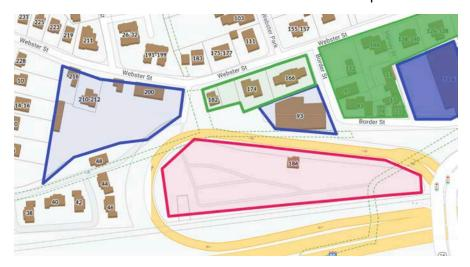
- The lot that is currently MRT on the bottom left corner of this map could be VC2. It currently has an apartment building that one day they might want to rebuild.
- Two more lots on Walnut could be VC2.



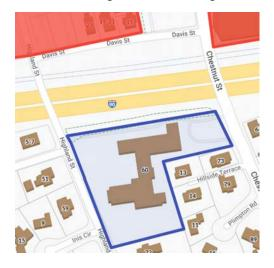
#### **West Newton**



- The MBTA parking lot in Waban is zoned so the MBTA parking lot in West Newton could also be zoned.
- A lot of underutilized land on the left side of this map.



• The VC2 on the other side of the Pike is Second Church. They wrote a letter asking why they were not being rezone since FUSN was. The have a large lot and large buildings now. There had been a school in one of their buildings that is no longer there. I could see how they might want to build housing on their lot.



#### Nonantum

• Some of Nonantum could have VC3



Detail from above map



#### **Newton Corner**



• Some of the lots north of the Pike could be VC2 instead of VC3 to transition to the neighborhood





#### **Newton Centre**



- The areas that could be VC2 instead of MRT currently have 3 story buildings on the lot. MRT would be downzoning those lots.
- On Beacon St., the second lot in from the corner of Centre and Beacon currently has a 1 story commercial building. Should be VC2 or VC3 instead of MRT.





To: Councilor Deborah Crossley, ZAP Chair

From: Ward 4 Councilor Chris Markiewicz

Subject: Amendments Proposed for Auburndale Village Center

Date: August 24, 2023

Dear Chair Crossley,

Please find my comments both general and specific to the Auburndale Village Center.

Also please find a parcel by parcel, recommendation/amendment to the parcel map as proposed in V 2.0 of the VCOD maps.

#38-22

#### **General Comments**

- Villages can be named anywhere. If subject only to proximity to the MBTA, a more equitable distribution of increased benefits and challenges associated with a VCOD designation should be considered.
- VC3 zones can be reduced in a way that the City can still meet its requirements under "Housing Choice". For reference note the proposal submitted by Councilor Wright at the ZAP meeting of 7.24.2023

## **Auburndale Village Specific Comments**

- Auburndale Center is not one of the larger village center areas, yet proportionately, the Planning Dept. has proposed a large number of VC3's as compared to other village centers. (VCs like Waban, which has a Green Line station in its center has no VC3s proposed)
- The parcels proposed for a VC3 designation on Auburn St and Lexington St., will effectively be at least one story more than specified as Auburn St, because Auburn St is on a rise above Commonwealth Avenue, of at least one story, if not more, creating the potential for a building as high as 90 feet as seen from the nearby houses on the south side of Commonwealth Ave. Hence the recommendation to change some of the VC3 parcels proposed there to VC2
- Commuter Rail service is limited and the platforms are not accessible to persons with physical disabilities. This condition does not support car free or light living, often cited as supporting smaller and denser housing.
- Auburndale Square is an "over capacity intersection". There is not much that can be done to reduce congestion. There should be a mechanism to ensure parking adequacy and traffic impact on any future VC development, regardless of what is adopted with respect to parking minimums.

March   Month   March   Marc	1004	Propoosed		Current	Councilor Recommen	THERMAN	
March   Marc	eet	by Planning	-	Zoning	dation	CONMENT	0.00
MRT YOU COMPONED WITH THE COUNTY  VOC SHEARLY CONTROL OF THE COUNTY  SHEARLY COUNTY  COUN		MRT	TWO FAMILY	MR1	MRT	As proposed As proposed	10000
WEST         TAY DODNEY         Country         Country           VCS         SMALL RETAIL STORE         BUT         VCZ         Ame right increased by rise of Authorn Streichter to Comm An Volume An An proposed An Volume An An proposed An Volume An Volume An Volume An Volume An An proposed An Volume An Volume An Volume An Volume An		MRT	TAX EXEMPT	MR1	MRT	Church	
Veg 3		MRT	TAX EXEMPT	MR1	MRT	Church	32251
Victor   Stricked, Expert Bull Lower   Victor	VST	VC3	SMALL RETAIL STORE	BU1	VC2	Max Height is increased by rise of Auburn St relative to Comm Av	16252
<ul> <li>70. 3 GRIGHAL OFFICE BULIDING BULI N</li></ul>	NST	VC3	GENERAL OFFICE BUILDING	BU1	VC2	Max Height is increased by rise of Auburn St relative to Comm Av	4524
Vo. 3   Park Bull DINGS   BUT   Vo. 22   Ank Height I increased by rise of Aubun 57 earlier to Comm An Vo. 3   Park Bull DINGS   BUT   Vo. 22   Ank Height I increased by rise of Aubun 57 earlier to Comm An Vo. 3   Park Bull DINGS   Park Bull DI	tn ST	VC 3	GENERAL OFFICE BUILDING	BU1	VC2	Max Height is increased by rise of Auburn St relative to Comm Av	2673
70 3 Mark Bull DINGS 2 Vot. 2 Aproposed interessed by rise of Aubun St relative to Comm An Vot. 2 Mark Bull DINGS 2 Vot. 2 Aproposed interessed by rise of Aubun St relative to Comm An Vot. 2 General Activities (1922 Vot. 3	RNST	VC 3	BANK BUILDINGS	BU1	VC2	Max Height is increased by rise of Auburn St relative to Comm Av	5522
7. C. SINGERIAL CHIEFELLIDING PARTY CONTRIBUTION PA	RN ST	VC 3	BANK BUILDINGS	BU1	, C2	Max Height is increased by rise of Auburn St relative to Comm Av	5148
VC 2 SUPPORMOMENT OF THE BUILDINGS BOLD VCZ STATE AND PROPOSED STATE A	KNSI	5 5	GENERAL OFFICE BUILDING	200	VC2	Max Height is increased by rise of Auburn St relative to Comm Av	11409
Sign subject is Special power   17 to test	MONWEALTH AVE	VC2	GENERAL OFFICE BUILDING	BUZ	VC2	As proposed	11300
VCC 2 GAS/FEARS ASTROYORS BILD VCC BEATH Height and massing Translation to readerced entrop accorate bestreet VCC 2 SHALL SETULISTEE BILD VCC BEATH Height and massing Translation to readerced entrop accorate bestreet VCC 2 SHALL SETULISTEE BILD VCC BEATH VCC BEATH VCC BEATH VCC BEATH VCC BILD VCC CONTRIBUTION BILD VCC CONTRIBUTI	MONWEALTH AVE	VC 2	SUPERMARKET	BUZ	VC2	As proposed. Still subject to Special permit 112k lot	121325
VC 2         SOALL SETALISTORE         BUT VOT         VCT CARREAUR SCHILTY         BUT VOT CARREAUR SCHILTY         A proposed carreaur SCHILTY         BUT VOT CARREAUR SCHILTY         BUT VOT CARREAUR SCHILTY         A proposed carreaur SCHILTY         BUT VOT CARREAUR SCHILTY         BUT VOT CARREAUR SCHILTY         A proposed carreaur SCHILTY         BUT VOT CARREAUR SCHILTY         A proposed Carreaur SC	MONWEALTH AVE	VC 2	GAS/REPAIR STATIONS	BUZ	VC1	Better Height and massing Transiton to residences directly across the Street	9988
VC 2         SHALL SETALISTORE         BUT         VCT         Relate Height and messing Transition to residences the Street           VC 2         SHALL SETALISTORE         BUT         VCT         Return Height and messing Transition to residences a foreity across the Street           VC 2         GENERAL CHICE BUILDING         BUT         VCZ         GENERAL CHICE BUILDING         BUT         VCZ           MRT         TWO FMALLY         MRT         As proposed         As proposed           MRT         TWO FMALLY         MRT         As proposed           MRT         As proposed         MRT         As proposed           MRT         As proposed         MRT         As proposed           MRT         As proposed         MRT         As proposed           VC2         SCHEDIAL CHICE BULLONG         BUT         VCT         PRAPERING SETAL           VC2         SCHEDIA CHICE BULL	MONWEALTH AVE	VC 2	CAR REPAIR FACILITY	BUZ	VC1	Better Height and massing Transiton to residences directly across the Street	4715
VC 2         SAME ITERLAL STORE         BUT1         VCT         Geneter Heighth and massaing Transition to residences directly across the Street           VC 2         GENERAL OFFICE BUILDING         BUT1         VCZ         Connex Building           VC 2         GENERAL OFFICE BUILDING         BUT1         VCZ         Connex Building           MRT         TWO FAMILY         MRT1         MRT1         Approposed           MRT         TWO FAMILY         MRT1         MRT2         Approposed           MRT         CONDOMINUM         MRT1         MRT2         Approposed           VC 2         GENERAL OFFICE BUILDING         BUT1         VCT         Approposed           VC 2         GENERAL OFFICE BUILDING         BUT2         VCT         Approposed           VC 2         GENERAL OFFICE BUILDING         BUT2         VCT         Approposed           VC 2         GENERAL OFFICE BUILDING         BUT2         VCT         Approposed           VC 3         SENERAL OFFICE	MONWEALTH AVE	VC 2	SMALL RETAIL STORE	BU1	VC1	Better Height and massing Transiton to residences directly across the Street	9357
VC 2 PARKING LOTS 9  VC 2 CREED ALL OFFICE BUILDING BUT VC2 Corner Building ART As proposed MRT TO PARKING LOTS 9  MRT TO PARKING MRT WAS A proposed MRT NO PARKING BUT VC2 CORNE BUILDING BUT VC2 CREED ALL OFFICE BUILDING BUT VC2 CREED ART MRT AS proposed MRT TO PARKING BUT VC2 CREED ART MRT AS proposed MRT TO PARKING BUT VC2 CREED ART MRT MRT AS proposed MRT TO PARKING BUT VC2 CREED ART MRT MRT AS PROPERED BUT VC2 CREED ART MRT MRT MRT MRT MRT MRT MRT MRT MRT M	IMONWEALTH AVE	VC 2	SMALL RETAIL STORE	BU1	VC1	Better Height and massing Transiton to residences directly across the Street	8009
NCC GENERAL CRITECE BULDING BULL NOT AND FAMELY NOT CAMELY NOT CAM	IMONWEALTH AVE	VC 2	PARKINGLOTS	BU1	VC1	Better Height and massing Transition to residences directly across the Street	12209
MRT TWO FAMILY MRT As proposed MRT TAR EXEMINATION MRT AND MRT AS A MRT AS A MRT AS A MATHEMATICAL STORE MATHEMATICAL STORE MRT AS A MATHEMATICAL STORE MATHEMATICAL STORE MRT AS A MATHEMATICAL S	AMONWEALTH AVE	VC 2	GENERAL OFFICE BUILDING	BU1	, CC2	Comer Building	15011
WRTT         YOUG AMAILY         WRTT         Approposed           WRTT         YOUG AMAILY         WRTT         Approposed           WRTT         TANDE SERIENT         MRTT         Approposed           WRTT         TANDE SERIENT         MRTT         Approposed           WRTT         TANDE SERIENT         MRTT         Approposed           WRTT         Approposed         Approposed         Approposed           VC2         GENERAL GETALL STORE         BUT         VC1         Approposed and part above seasons and provided and an analy Comm. An intersection. a VC2 would allow more than double the axiding height, transition           VC2         GENERAL GETALL STORE         BUT         VC1         Appropried from the above neathly Comm. An intersection. a VC2 would allow more than double the axiding height, transition           VC2         GENERAL GETALL STORE         BUT         VC1         Appropried from an analty Comm. An intersection. a VC2 would allow more than double the axiding height, transition           VC2         GENERAL GETALL STORE         BUT         MC7         Appropriate that in a an analty Comm. An intersection. a VC2 would allow more than double the axiding height, transition           VC2         STARLINE LOTS         BUT         MC7         Approach Free Company of the axiding than housing proportionate to existing. Proposed VC2 will allow elimination of almost all open space	AMONWEALTH AVE	MRT	TWO FAMILY	MR1	MRT	As proposed	6970
WRT         OND CARAINTY         WART         A per posed           MRT         A per posed           MRT         A per posed           MRT         A per posed           VC2         GENERAL OFFICE BUILDING         BU1         VC1         A per posed           VC2         SMALL RETALL STORE         BU1         VC1         A per posed           VC2         GENERAL OFFICE BUILDING         BU2         VC2         A per posed           VC2         SMALL RETALL STORE         BU2         VC2         A per posed           VC2         STABLL RETALL STORE         BU2         VC2         A per posed bit and sea above neathly Corms. An intersection. a VC2 would allow more than double the axisting height, transform and analow above meantly Corms. An intersection. a VC2 would allow more than double the axisting height, transform and analow above meantly Corms. An intersection. a VC2 would allow more than double the axisting height, transform and analow above meantly Corms. An intersection. a VC2 would allow more than double the axisting height, transform and analow above meantly corns. An intersection. a VC2 would allow more than double the axisting height, transform and analow above meantly corns. An intersection and an intersection. a VC2 would allow more than double the axisting height, transform and an intersection. a VC2 would allow more than double the axisting height, transform and an intersection. a VC2 would allow more than double the axisting height, transform and an intersection and an intersecting. Proposed VC2 will allow elimination of almost all open spac	2138-2140 COMMONWEALTH AVE	MRT	TWO FAMILY	MR1	MRT	As proposed	8527
MKRT TAX DEMANT MKRT AX DEMONDRAINUM MKRT AS proposed  WEST CONDOMINIUM MKRT WAS A proposed  VC 2 GENERAL OFFICE BUILDING BUZ VC  SIMALI RETAIL STORE  BUJ VC  SIMALI RETAIL STORE  SIMALI STORE  SIMALI RETAIL STORE  SIMALI ST	2142-2144 COMMONWEALTH AVE	MRT	TWO FAMILY	MR1	MRT	As proposed	7010
MRT   CONDOMINIUM   MRT   MRT   As proposed branches that free above nearby Corm. Av intersection, a VC2 would allow more than double the existing height, transition and shadow issues	2148-2150 COMMONWEALTH AVE	MRT	TAX EXEMPT	MR1	MRT	As proposed	8310
CENTRIAL OFFICE BUILDING   CENTRAL OFFICE	2158-2160 COMMONWEALTH AVE	MRT	CONDOMINIUM	MR1	MRT	As proposed	7942
VC2   GENERAL OFFICE BUILDING   BU2   VC1   A parcels that free above nearby Comm. Av intersection, a VC2 would allow more than double the existing height, transition and shadow issues and shadow issues   VC2   SMALL RETAIL STORE   BU2   VC2   A parcels that free above nearby Comm. Av intersection, a VC2 would allow more than double the existing height, transition of affects above nearby Comm. Av intersection, a VC2 would allow more than double the existing height, transition of affects and shadow issues   VC3   GENERAL OFFICE BUILDING   BU2   VC2   A parcels that free above nearby Comm. Av intersection, a VC2 would allow more than double the existing height, transition of affects and shadow issues   Special Fermit, VC3 possible if sthing and footprint remains as is.   NOT buildable   NOT   NOT builda	409-411 LEXINGTON ST	VC 2	GENERAL OFFICE BUILDING	BU1	VC1	4 parcels that rise above nearby Comm. Av intersection, a VC2 would allow more than double the existing height, transition and shadow issues	8384
VC2 SHARLISTORE BULDING BUZ VC1 and shadow issues vocable of substitutions but the statement of the substitution but the statement of the substitution of of substit	417-427 LEXINGTON ST	VC 2	SMALL RETAIL STORE	BU1	VC1	4 parcels that rise above nearby Comm. Av intersection, a VC2 would allow more than double the existing height, transition and shadow issues	7350
VC2 GENERAL CETTORIE BUZ VC2  VC2 GENERAL CONTINUENCE BUZ VC2  VC2 GENERAL CONTINUENCE BUZ VC2  VC2 RESIDENTIAL  BUT MRT STAIL STORE  VC2 PARKING LOTS  PARKING LOTS  VC2 PARKING LOTS  VC2 PARKING LOTS  VC3 GENERAL CONDOMINUUM MRT STAIL STORE  VC2 PARKING LOTS  VC3 MINET TWO FAMILY  VC2 PARKING LOTS  VC3 MINET STORE  VC3 MINET STAIL STORE  VC3 MINET STORE  VC3 MINET STORE  VC3 MINET STAIL STORE  VC3 MINET STORE  VC3 MINET STAIL STAIL STORE  VC3 MINET STAIL S	430-436 LEXINGTON ST	VC 2	GENERAL OFFICE BUILDING	BUZ	VC1	4 parcels that rise above nearby Comm. Av intersection, a VC2 would allow more than double the existing height, transition and shadow issues	8216
VC 3   GENERAL OFFICE BUILDING   BUZ   Not buildable	438-442 LEXINGTON ST	VC 2	SMALL RETAIL STORE	BUZ	VC1	4 parcels that rise above nearby Comm. Av intersection, a VC2 would allow more than double the existing height, transition and shadow issues	8065
Factor   Laboration   Laborat	450 LEXINGTON ST	VC 3	GENERAL OFFICE BUILDING	BUZ	VC2	3 possible if siting and footprint remains as	45473
FE VC 2 PARKING LOTS BU11 MRT Small lot, if not parking than housing proportionate to existing; Proposed VC2 will allow elimination of almost all open space  Small lot, if not parking than housing proportionate to existing; Proposed VC2 will allow elimination of almost all open space  NC 2 TWO FAMILY MRT	MELROSE AVE	VC 2	UNDEVELOPABLE LAND RESIDENTIAL	BU1	MRT	Not buildable	2881
Facility   Cocondominium   MRT   Small lot, if not parking than housing proportionate to existing; Proposed VC2 will allow elimination of almost all popen space   Small lot, if not parking than housing proportionate to existing; Proposed VC2 will allow elimination of almost all open space   MRT   CONDOMINIUM   MRT   MRT   MRT   Small lot, can and should remain housing; Proposed VC2 will allow elimination of almost all open space   CONDOMINIUM   MRT   MRT   Small lot, can and should remain housing; Proposed VC2 will allow elimination of almost all open space   CONDOMINIUM   MRT   MRT   Small lot, can and should remain housing; Proposed VC2 will allow elimination of almost all open space   CONDOMINIUM   MRT   MRT   Small lot, can and should remain housing; Proposed VC2 will allow elimination of almost all open space   CONDOMINIUM   MRT   MRT   Small lot, can and should remain housing; Proposed VC2 will allow elimination of almost all open space   CONDOMINIUM   MRT   MRT   Small lot, can and should remain housing; Proposed VC2 will allow elimination of almost all open space   CONDOMINIUM   MRT   MRT   Small lot, can and should remain housing; Proposed VC2 will allow elimination of almost all open space   CONDOMINIUM   MRT   MRT   Small lot, can and should remain housing; Proposed VC2 will allow elimination of almost all open space   CONDOMINIUM   MRT   MRT   MRT   MRT   Small lot, can and should remain housing; Proposed VC2 will allow elimination of almost all open space   CONDOMINIUM   MRT   M	11 MELROSE AVE	VC 2	PARKING LOTS	BU1	MRT	Small lot, if not parking than housing proportionate to existing; Proposed VC2 will allow elimination of almost all open space	2886
Farking Lots   MRT   M	17 MELROSE AVE	VC 2	PARKING LOTS	BU1	MRT	Small lot, if not parking than housing proportionate to existing; Proposed VC2 will allow elimination of almost all open space	12649
THREE FAMILY MR2 MR1 Small lot, can and should remain housing; Proposed VC2 will allow elimination of almost all open space  MRT CONDOMINIUM MR2 MR1 MR1 MR2  VC2 CONDOMINIUM MR2 MR1 Small lot, can and should remain housing; Proposed VC2 will allow elimination of almost all open space  VC3 CONDOMINIUM MR2 MR1 Small lot, can and should remain housing; Proposed VC2 will allow elimination of almost all open space  VC3 THREE FAMILY MR2 MR1 Small lot, can and should remain housing; Proposed VC2 will allow elimination of almost all open space  VC3 THREE FAMILY MR2 MR1 Small lot, can and should remain housing; Proposed VC2 will allow elimination of almost all open space  VC3 THREE FAMILY MR2 MR1 Small lot, can and should remain housing; Proposed VC2 will allow elimination of almost all open space  VC3 THREE FAMILY BU1 VC1 Plently of footprint, more consistent height wise with abutting lots  VC3 APARTMENT (4.8 UNITS) BU1 VC1 Plently of footprint, more consistent height wise with abutting lots	TANK TOOL	200	STO LOMINGAG	<u>a</u>	TOW	Small lot, if not parking than housing proportionate to existing; Proposed VC2 will allow elimination of almost all	000
MRT CONDOMINUIM MR2 MR7 Small bit, can and should remain housing; Proposed VC2 will allow elimination of almost all open space  VC 2 CONDOMINUIM MR2 MR7 Small bit, can and should remain housing; Proposed VC2 will allow elimination of almost all open space  VC 3 SINGLE FAMILY MR2 MR7 Small bit, can and should remain housing; Proposed VC2 will allow elimination of almost all open space  VC 3 THREE FAMILY MR2 MR7 Small bit, can and should remain housing; Proposed VC2 will allow elimination of almost all open space  VC 3 MIXED USE  VC 3 MIXED USE  VC 3 MIXED USE  VC 3 MIXED SM3 BU1 VC1 Plently of footprint, more consistent height wise with abutting lots  VC 3 APARTMENT (4.8 UNITS)  VC 3 APARTMENT (4.8 UNITS)  VC 4 APARTMENT (4.8 UNITS)	POSE AVE	VC 2	TAYOFAMILY	MR2	MRT	Optil space Comel Layers Comel Layers and should ramain housing: Dronocad V/C? will allow alimination of almost all popul	7260
VC 2         CONDOMINIUM         MRT         Small lot, can and should remain housing; Proposed VC2 will allow elimination of almost all open space           VC 2         CONDOMINIUM         MRZ         MRT         Small lot, can and should remain housing; Proposed VC2 will allow elimination of almost all open space           VC 3         THREE FAMILY         MRZ         MRT         Small lot, can and should remain housing; Proposed VC2 will allow elimination of almost all open space           VC 3         THREE FAMILY         MRZ         MRT         Small lot, can and should remain housing; Proposed VC2 will allow elimination of almost all open space           VC 3         MIXED USE         MRT         TBD         Turtle Lane, want to allow the approved SP to be completed           VC 3         THREE FAMILY         BU1         VC1         Plenty of footprint, more consistent height wise with abutting lots           VC 3         APARTMENT (4.8 UNITS)         BU1         VC1         Plenty of footprint, more consistent height wise with abutting lots	LROSEST	MRT	CONDOMINIUM	MR1	MRT		12960
MRT TWO FAMILY VC 2 CONDOMINIUM MR2 MRT Small lot, can and should remain housing; Proposed VC2 will allow elimination of almost all open space VC 3 SINGLE FAMILY MR2 MRT Small lot, can and should remain housing; Proposed VC2 will allow elimination of almost all open space VC 3 THREE FAMILY MR2 MRT Small lot, can and should remain housing; Proposed VC2 will allow elimination of almost all open space VC 3 MIXED USE MR1 TBD Turle Lane, want to allow the approved SP to be completed VC 3 THREE FAMILY BUT VC1 Plenty of footprint, more consistent height wise with abutting lots	ROSEST	VC 2	MINIMOGNOO	MR2	MRT	Cmall lot can and chould remain bousine: Dronocad VC2 will allow alimination of almost all onen cnare	6250
VC 2         CONDOMINIUM         MRT         Small lot, can and should remain housing; Proposed VC2 will allow elimination of almost all open space           VC 3         SINGLE FAMILY         MRZ         MRT         Small lot, can and should remain housing; Proposed VC2 will allow elimination of almost all open space           VC 3         THREE FAMILY         MRZ         MRT         Small lot, can and should remain housing; Proposed VC2 will allow elimination of almost all open space           VC 2         MIXED USE         MRT         Turtle Lane, want to allow the approved SP to be completed           VC 3         THREE FAMILY         VC1         Plenty of footprint, more consistent height wise with abutting lots	267 MELROSE ST	MRT	TWO FAMILY	MR1	MRT		11121
VC 3         SINGLE FAMILY         MRZ         MRT         Small lot, can and should remain housing; Proposed VC2 will allow elimination of almost all open space           VC 3         THREE FAMILY         MRZ         MRT         Small lot, can and should remain housing; Proposed VC2 will allow elimination of almost all open space           VC 2         MIXED USE         MRT         Turfle Lane, want to allow the approved SP to be completed           VC 3         THREE FAMILY         VC1         Plenty of footprint, more consistent height wise with abutting lots	268 MELROSE ST	VC 2	CONDOMINIUM	MR2	MRT	Small lot, can and should remain housing: Proposed VC2 will allow elimination of almost all open space	6250
VC 3         THREE FAMILY         MRZ         MRT         Small lot, can and should remain housing; Proposed VC2 will allow elimination of almost all open space           VC 2         MIXED USE         MRT         TBD         Turfle Lane, want to allow the approved SP to be completed           VC 3         THREE FAMILY         BU1         VC1         Plenty of footprint, more consistent height wise with abutting lots	278 MELROSE ST	VC 3	SINGLEFAMILY	MR2	MRT	Small lot, can and should remain housing; Proposed VC2 will allow elimination of almost all open space	5970
VC 2 MIXED USE MR1 TBD Turtle Lane, want to allow the approved SP to be completed VC 3 THREF FAMILY BU1 VC1 Plenty of footprint, more consistent height wise with abutting lots VC 3 APARTMENT (4.8 UNITS) BU1 VC1 Plenty of footprint, more consistent height wise with abutting lots	280-282 MELROSE ST	VC 3	THREE FAMILY	MR2	MRT	Small lot, can and should remain housing; Proposed VC2 will allow elimination of almost all open space	4370
VC3 THREFAMILY BU1 VC1 VC3 APARTMENT (4-8 UNITS) BU1 VC1	283 MELROSE ST	VC 2	MIXED USE	MR1	TBD	Turtle Lane, want to allow the approved SP to be completed	43783
VC 3 APARTMENT (4-8 UNITS) BU1 VC1	284 MELROSE ST	VC 3	THREE FAMILY	BU1	VC1	Plenty of footprint, more consistent height wise with abutting lots	4638
	286 MELROSE ST	VC 3	APARTMENT (4-8 UNITS)	BU1	VC1	Pienty of footprint, more consistent height wise with abutting lots	2867

2022-2023 City of Newton

## Memorandum



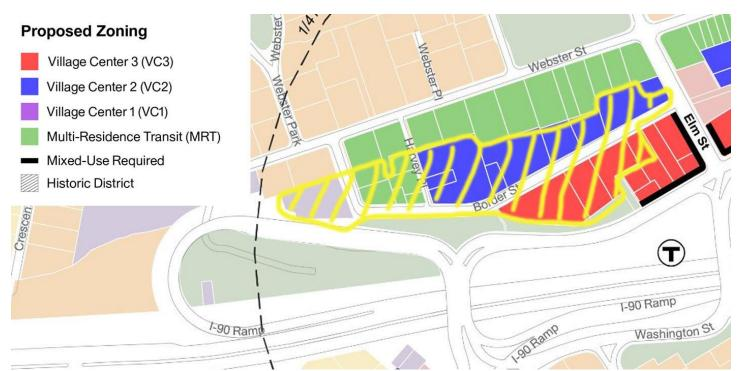
**To:** Barney S. Heath, Director of Planning and Development; Jennifer Caira, Deputy Director

From: Councilor Julia Malakie

**Re:** Amendment to VCOD map for West Newton: retain current zoning for Border Street & Harvey Place Manufacturing zone

**Date:** August 18, 2023

I am requesting amendments to remove the Border Street and Harvey PI parcels currently zoned Manufacturing from the proposed Village Center Overlay District. (See map below, and parcel list on following page).



**Retain current zoning: Manufacturing** 

Number	Street	Current District	Land Use (Assessors Database)/ (current business)	Planning Dept proposed
7	Border St	Man	Small retail, offices	VC2
25	Border St	Man	Auto repair	VC2
35	Border St	Man	Comm whse (Felix Doolittle)	VC2
39-45	Border St	Man	Comm Whse	VC2
49	Border St	Man	Ind office	VC2
55-67	Border St	Man	R&D (Automatic Laundry)	VC2
11	Harvey PI	Man	Parking, garage	MRT
17	Harvey PI	Man	SF	MRT
21	Harvey PI	Man	2F	MRT
79	Border St	Man	SF	MRT
83-85	Border St	Man	Condos	MRT
93	Border St	Man	Ind factory	
97	Border St	Man	Retail equip (RP Holmes)	MRT
11-13	Lucas Ct	Man	Parking lot	VC3
24	Border St	Man	Ind whse	VC3
30	Border St	Man	Auto repair	VC3
38	Border St	Man	Office bldg (Langione Dance Center)	VC3

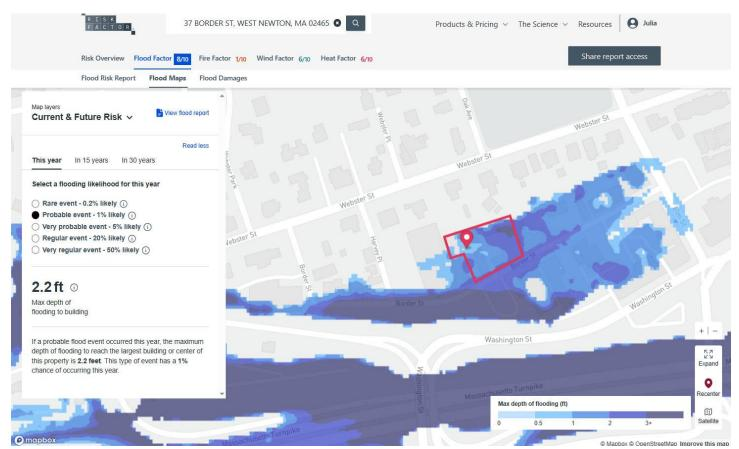
#### Reason #1:

Border Street is one of the few remaining Manufacturing zones in Newton, part of our shrinking commercial tax base that we should be trying to retain, and home to some very successful businesses. These include:

- Automatic Laundry, a successful and growing family-owned company which supplies and services communal laundry equipment to residential properties, colleges, and businesses around New England and beyond
- Joanne Langione Dance Center, a very busy dance school founded in 1976
- <u>Felix Doolittle</u>, which produces personalized stationery and products, founded by Newton residents, watercolor artist Felix Fu and his wife Loren Sklar in 2003. Their customers are nationwide; one day there I met a couple of customers on vacation from Oregon who'd stopped by to visit.
- R.P. Holmes, a third-generation family-owned plumbing and HVAC company.

#### Reason #2:

Border Street is an unofficial flood zone – not on the FEMA flood maps, but recognized by First Street Foundation's riskfactor.com property lookup site:



This is not just a theoretical risk. Flooding has happened four times just since I've been on City Council: in June 2020, August 2021, and July 29 and August 8 this summer.

Border Street really wants to be Cheesecake Brook, which is culverted under the length of the street. Whatever flooding might normally occur in this low-lying area is exacerbated by the fact that at the Elm Street end, the cross sectional area of the culvert is constricted by about half, to accommodate a large MRWA water main running under Elm Street. In past decades, the culvert was apparently big enough to handle rain despite the constriction, but increasingly intense storms in recent years cause the culvert to fill up and flood the street, as I recorded on July 29 <a href="https://youtu.be/sm6HO1wCR78">https://youtu.be/sm6HO1wCR78</a> and August 8 <a href="https://youtu.be/PX22KkCHEeM">https://youtu.be/PX22KkCHEeM</a>

On August 8, when Newton got 2.77 inches of rain, Needham got about 6 inches and Billerica 7 inches, so it's pure luck that our flooding was not worse.

MWRA predictably does not want to move their water main, and DPW has not found a solution.


Border Street is also proposed to be part of the MBTA Communities overlay district. The state's guidelines about location of districts state:

When choosing the location of a new multi-family zoning district, every MBTA community should consider how much of a proposed district is sensitive land on which permitting requirements and other considerations could make it challenging or inadvisable to construct multi-family housing. For example, an MBTA community may want to avoid including in a multi-family zoning district areas that are subject to flooding, or are known habitat for rare or threatened species, or have prime agricultural soils in active agricultural use.


As Councilor Norton has pointed out, "may" really should be "should" in the context of flooding. Newton does not need Border Street to meet our MBTA Communities target, and including it could find future residents getting up in the middle of the night to move their cars to higher ground, or finding their cars totaled like recent Library visitors.

The following pages are a few photos from each of the recent floods.

# June 2020 (Automatic Laundry security camera video)



#38-22
June 2020 (Automatic Laundry - flooding reached equipment area)



# August 2021 (provided by Galaxy Auto Body)








August 8, 2023











From: Councilor Susan Albright

Add VC2 or VC3

Washington vision plan showed Newtonville all the way to crafts st. We should at least consider adding this block in as the Newtovnille station has an entrance at harvard st

675 Walnut st

Park lot between Marty's and Whole Foods

641 Washington ST - Whole Foods

This area was identified as part of the village in the Vision plan - Maybe even VC3 would be possible here.

#### Change fron VC3 to MRT- these back up to residental area

66-68 Austin st

70-72 Austin ST

Change from VC3 to VC2 - these back up to a lot of MRT and approach the 3 story new senior center.

324 Walnut st

108 Madison

336-348 Walnut St

2022-2023 City of Newton



To: Zoning & Planning Committee

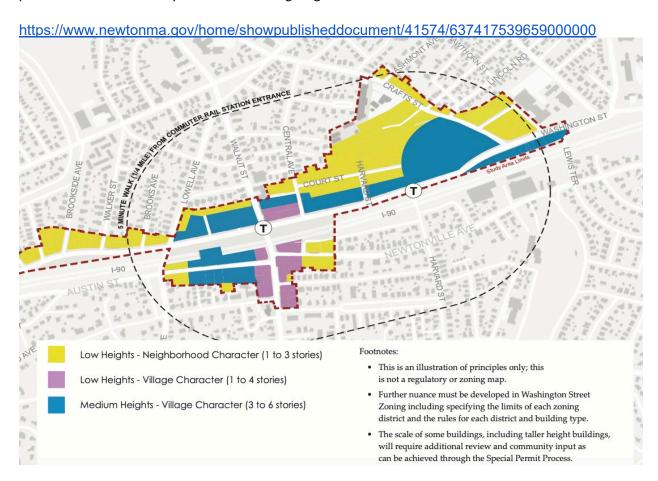
From: Tarik J. Lucas, Councilor At-Large, Ward 2

Date: August 4th, 2023

Subject: Amendments to Village Center Zoning

1. Change all parcels in the village of Newtonville on Walnut Street south of the Massachusetts Turnpike that are proposed in the overlay district as VC3 to VC2.

The reason for this change is simple. The densest and tallest buildings in Newtonville should be reserved for certain parcels along Washington Street. Allowing 5-story building along a narrow and small street will create a "canyon-like effect". If a developer wishes to build 5-stories or taller, that should require a special permit. Also, the Washington Street Vision Plan, which was adopted in December 2019 and is part of Newton's Comprehensive Plan, calls for a 4-story maximum building height on this section of Walnut Street. I have provided a link to the Washington Street Vision Plan, and a map from the vision plan which states a 4-story maximum building height on Walnut Street.



Thoughts on Village Center Zoning Map V2	Interactive Zoning Map >>>>>	https://gis2.ci.newton.ma.us/vczoningcompare.html	KEY		
				new detail since W6	6 meetir
Principle	Additional Notes	Recommended Change		new thought	
Focus MRT on zones already zoned MR recognizing need to keep Centre St for connectivity	Highlands and Centre MRT is mostly in areas zoned MR but does include pockets of SR zones	a. Remove all Hyde St., Cushing St. and Allerton Rd. parcels from MRT unless any needed for connectivity of 50%	Include	d in mock-up of new	map
		b. Remove 15 -55 Woodcliff from MRT	Include	d in mock-up of new	map
		c. Remove 40,46,56 Columbus from MRT (only 40 is currently multi-family)	Include	d in mock-up of new	map
		d. Consider whether UCC parsonage 60 Columbus should be MRT or not	not incl	uded	
		e. Remove 63 & 69 Columbus from MRT (63 is currently a 2 family)	Include	d in mock-up of new	map
		f. Remove 62 & 68 Chester from MRT	Include	d in mock-up of new	map
		g. Remove 14 Standish from MRT	Include	d in mock-up of new	map
		h. Remove 56, 50 and 38 Paul from MRT (56 is 2 family)	Include	d in mock-up of new	map
		i. Remove Chesley, Everett, Dalton parcels from MRT unless needed as transition for adj VC zone	Include	d in mock-up of new	map
		j. Remove 35 Pleasant and 40, 46, 48 and 49 Pehlem parcels from MRT (all SF/SR)	Include	d in mock-up of new	map
Pair back MRT zones in Newton Centre that are not likely to result in conversions due to small lot size, most are 2 already 2 family		a. Remove 82-128 Herrick from MRT b. Remove 3-61/63 Ripley and 18/20 - 56 Ripley from MRT			
		c. Remove 95-145 Langley and 100-154 Langley from MRT			
		d. Remove 9/11 - 37 Knowles from MRT	-		
		e. Remove 62 Chase from MRT	-		
		f. Remove 112-168/170 Warren from MRT	-		
		g. Remove all properties on Glen, Elgin, Glazer and Maple Park from MRT			
Expand MRT to close-by adjacent properties already 3 zoned MR		a. Add 178-180 Sumner, 170-172 Sumner, 161-163 Sumner to adjacent MRT zone			
		b. Add 192 Gibbs, 195 Gibbs to adjacent MRT zone	Include	d in mock-up of new	map
		c. Add 1120-1122 Centre to adjacent MRT zone			
4 BU (or current BU use) should be VC1/2/3 not MRT	BU to MRT is a significant downgrade	a. Change 1345 thru 1365 Centre from MRT to VC2			
,		b. Change 1400 Centre St. from MRT to VC2 (similiar to current use)	Include	d in mock-up of new	map
		c. Change 858 Walnut and 860-862 Walnut from MRT to VC1	Include	d in mock-up of new	map
		d. Change 837-847 Beacon St from MRT to VC2 or VC3			
BU (or current BU use) should be VC1/2/3 not MRT		e. Change 849-851 Beacon from MRT to VC1	Include	d in mock-up of new	map
		•		·	Ť
Change BU with current residential use to MRT	Create better transition business to residential	a. Add 58-60 Brentwood and 54 Brentwood to MRT	Include	d in mock-up of new	map
Add more BU (BU use) zones in the 1/2 mile radius to VCZ		a. Add 53 Winchester (Creata A Cook) as VC2 or VC3	Include	d in mock-up of new	map
		b. Add 40/44 - 90 Winchester as VC2	1	,	
		c. Add 98-100 Winchester and 10-12 Dedham as VC1			
7 Don't down zone current multi-family housing		a. Change 33 and 53 Paul St. (3 story apartment buildings) from MRT to VC2	Include	Included in mock-up of new map	
B Encourage the adaptive re-use of historic/iconic village cer	iter buildings	a. Change 1135 Walnut St. (St. Pauls Epis) from VC2 to MRT or VC1			
January Communication of the C		b. Change 1141-1145 Walnut St. (Christian Science) from VC2 to MRT or VC1	-		
9 Other changes		a. Remove VC3 abutting/over Sudbury Aquaeduct on Lyman			
7 Other changes		a. Remove 400 abutangover outbury Aquacouct on Eyman	Include	a in mock-up of new	Пар
Open Questions  Will there still be INI (infolw & infiltration) payments with by	right development? If so will any portion of this he allow	ated to other neighborhood improvements? What about support for NewMO and BlueBike	2		
2 Require minimum open space on MRT to encourage some	7.	area to other neighborhood improvements: vinat about support for Newino and bluebike			
What encourages planting big trees in the front yard?	asable green space and nees.				
0 , 0 0					
4 Should we have maximum parking, especially in MRT?	102				
5 What rules govern lot subdivision such as minimum frontage	ge?				

# Proposed Changes in Newton Center south of T





Proposed Changes in Newton Center north of T



Remove these properties from MRT



Add these properties to MRT



Change these properties from MRT to VC2 or VC3



Change these properties from MRT to VC1



Remove this property from VC3



#### Proposed Changes in Newton Center west of T



Remove these properties from MRT



Add these properties to MRT



Change these properties from MRT to VC2



# Proposed Changes in Four Corners



Add these properties to MRT



Add these properties to VC2



Proposed Changes in Newton Highlands



Remove these properties from MRT



Change these properties from VC2 to VC1 or MRT



# Proposed Changes Highlands South



Remove these properties from MRT



Change these properties to VC2 or VC3



Change these properties to VC1

