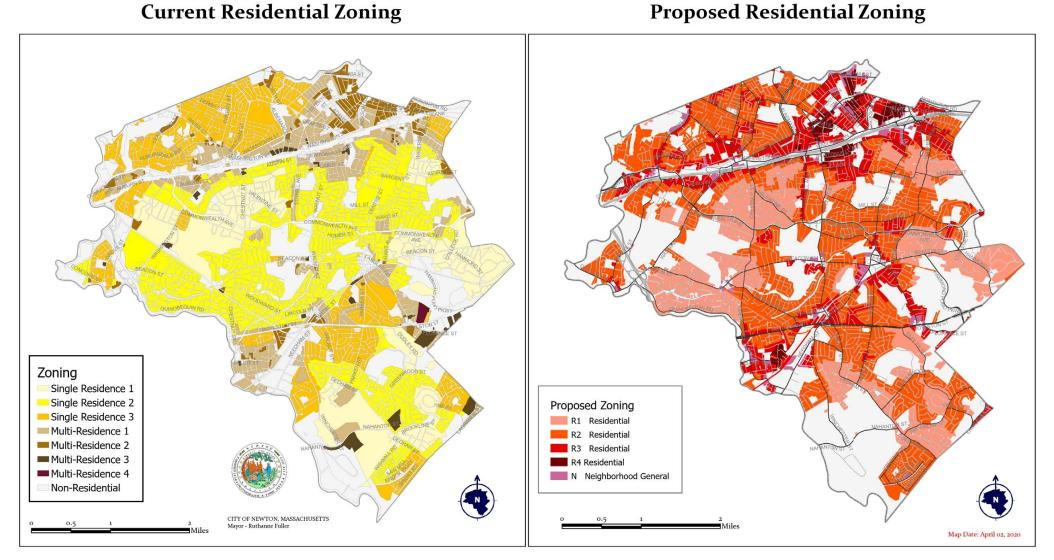
# **Current and Proposed Zoning Districts**

City of Newton, Massachusetts

Drop cood Do

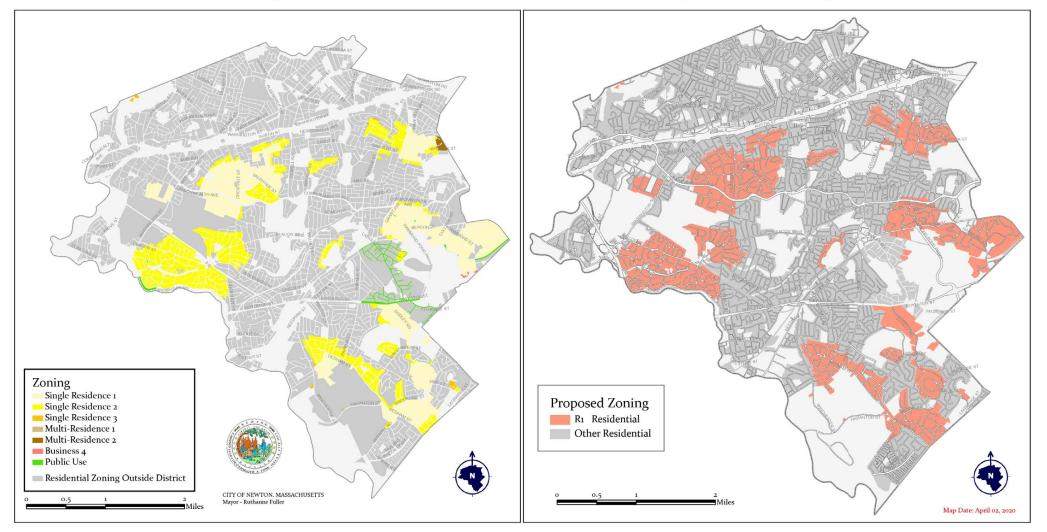


# **Proposed R1 Zoning District**

City of Newton, Massachusetts

#### **Current Zoning in R1 District**

**Proposed R1 Zoning District** 



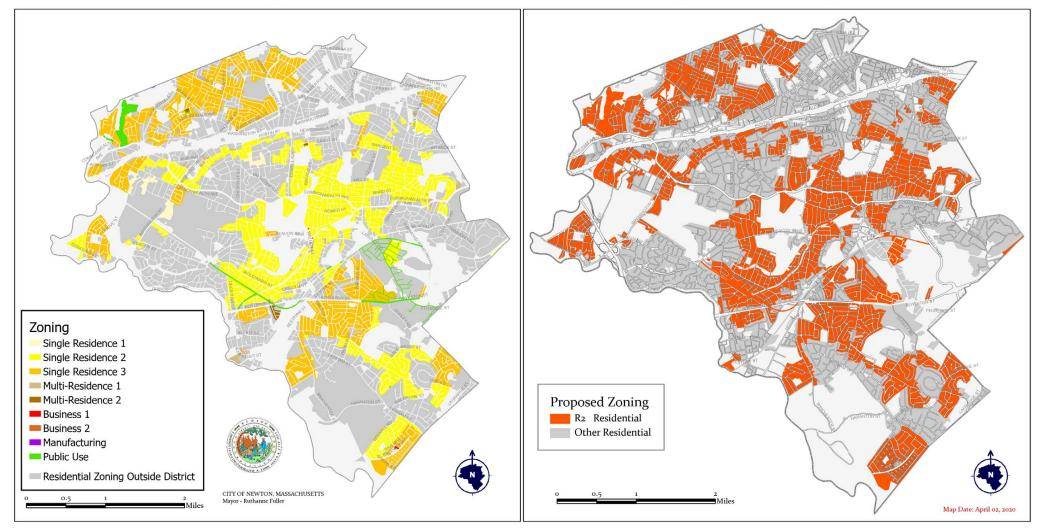
# **Proposed R2 Zoning District**

City of Newton, Massachusetts

#### Attachment A

#### **Current Zoning in R2 District**

**Proposed R2 Zoning District** 

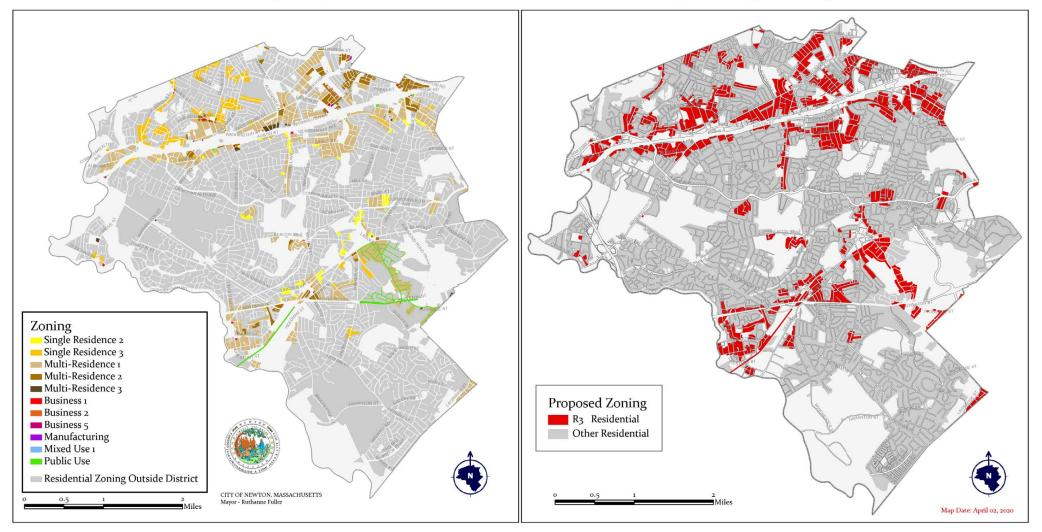


# **Proposed R3 Zoning District**

City of Newton, Massachusetts

#### **Current Zoning in R3 District**

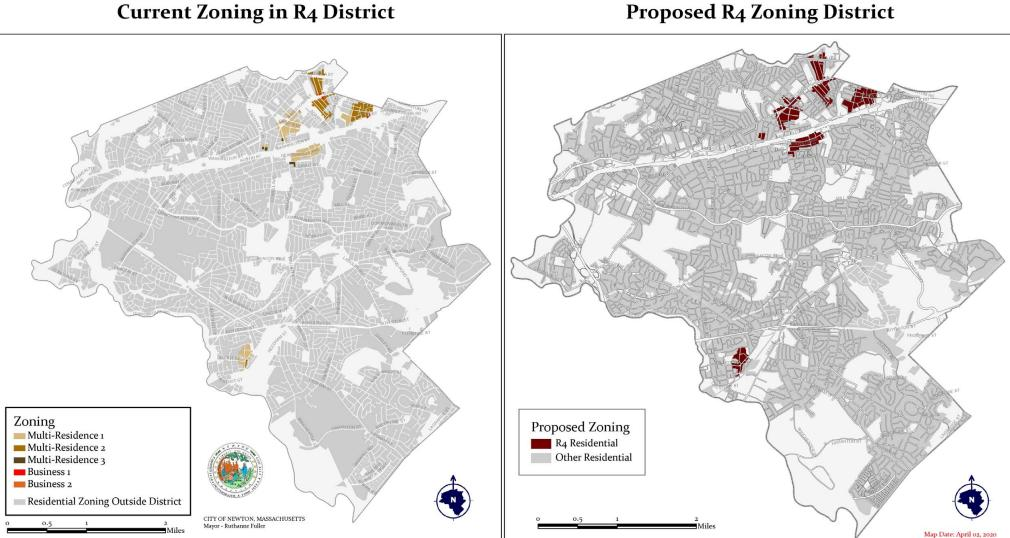
**Proposed R3 Zoning District** 



# **Proposed R4 Zoning District**

City of Newton, Massachusetts

#### Attachment A



#### **Proposed R4 Zoning District**

### **Proposed Neighborhood General Zoning District**

City of Newton, Massachusetts

**Current Zoning in N District Proposed N Zoning District** Zoning Single Residence 2 Single Residence 3 Multi-Residence 1 **Context Districts** Multi-Residence 2 N Neighborhood General Multi-Residence 3 Other Residential Business 1 Business 2 Manufacturing Mixed Use 1 Mixed Use 2 Public Use 🚃 Residential Zoning Outside District CITY OF NEWTON, MASSACHUSETTS Mayor - Ruthanne Fuller Miles Map Date: April 02, 2020

Attachment A