


### Newton's Climate Change Vulnerability Assessment and Action Plan

Welcome
Newton
The Garden City

Zoning and Planning Committee
October 22, 2018

#### Tonight's Agenda

- Description of a CCVA
- Development of Newton's CCVA
- Newton's climate threats
- Newton's vulnerable infrastructure
- Newton's vulnerable populations
- ► Framework of Newton's Action Plan
- Your input!



## What is a Climate Change Vulnerability Assessment?

- ▶ Puts new focus (climate resiliency) on existing planning and implementation efforts
- ▶ Identifies climate vulnerabilities
  - ▶ Climate events: increased frequency and intensity of extreme flooding and heat
  - ▶ Populations: elderly, asthmatic, young, non-English speaking, isolated, disabled
  - ▶ Infrastructure: hospitals, bridges, transportation, emergency management centers
- Suggests actions for Newton to reduce the risk of harm to:
  - People
  - Infrastructure
  - Natural resources
- Suggests actions for Newton to speed recovery from climate events


#### History of and Next Steps for Newton's CCVA

- 2016 Began compiling the data for Climate Change Vulnerability Assessment
- 2017-2018 Extensive meetings with City Department Heads and staff
   Workshops with stakeholders
  - Assessment and Action Plan drafted and carefully vetted
- April 2018 CCVA draft submitted to the State EOEEA for the Municipal Vulnerabilities Preparedness (MVP) Program certification and grant eligibility
   EOEEA requested that we conduct more community engagement
- May 2018 City applied for and received \$48,000 Planning Grant from EOEEA for community engagement
- Fall 2018 Community engagement events with MAPC
  - October 22<sup>nd</sup>: ZAP Presentation
  - October 29<sup>th</sup>: Public Workshop
  - December 10<sup>th</sup>: ZAP Public Hearing

#488-18

### Draft CCVA and Action Plan Contributors

- Department Heads & Staff (Steering Committee)
  - Mayor's Office
  - ► Health and Human Services
  - Police
  - ▶ Fire
  - ▶ DPW
  - Planning
  - Sustainability
  - ► Public Buildings
  - Parks and Rec.
- Stakeholders
  - ► Environmental groups, leaders
  - ▶ Newton-Needham Chamber of Commerce
- MAPC leader in municipal planning



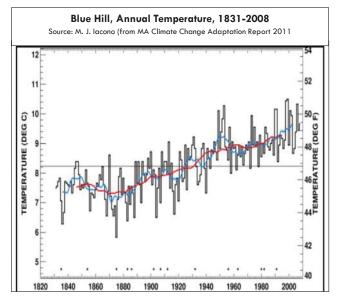
#### Newton's Most Significant Threats. . .

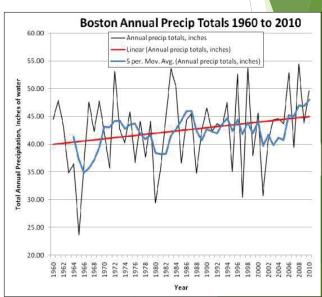
Extreme heat events

Extreme fleat events

▶ Inland flooding from increased predipitation

#488-18



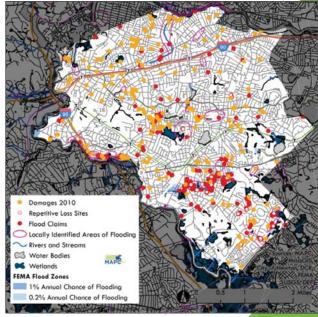


#### Threats to people and infrastructure

► Hot spots/heat islands

Land Surface Te

▶ Flooding



#### Vulnerable infrastructure

- ► Emergency operations facilities (police, fire, shelters)
- Sewer pump stations
- Power sub-stations
- ► Hospital
- ► Senior housing, assisted living, nursing homes
- Affordable housing
- Communications facilities
- Schools and child care facilities



#488-18

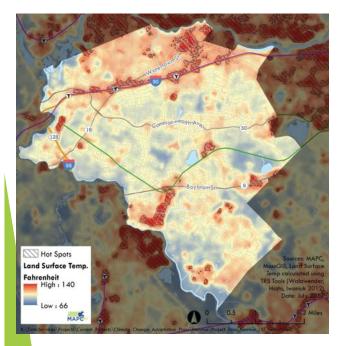
#488-18

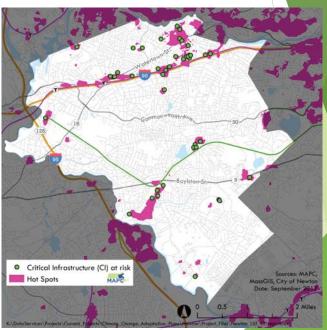
#### #488-18

#488-18

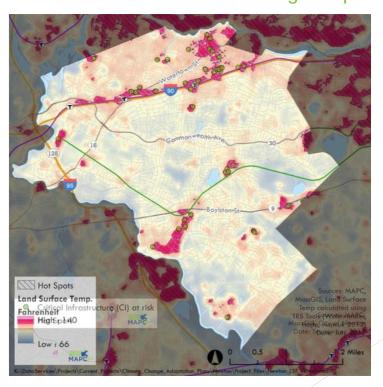
#### Past development influences climate change impacts - heat

▶ Much critical infrastructure is sited in densely developed (i.e., hot spots)



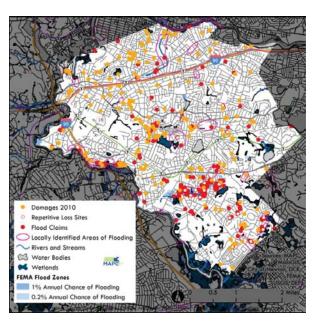


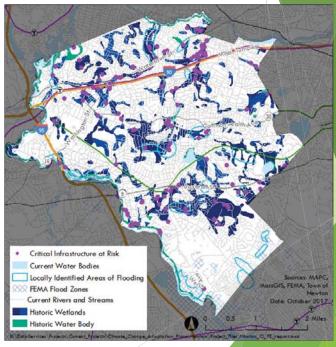
#### Past development influences climate change impacts - heat

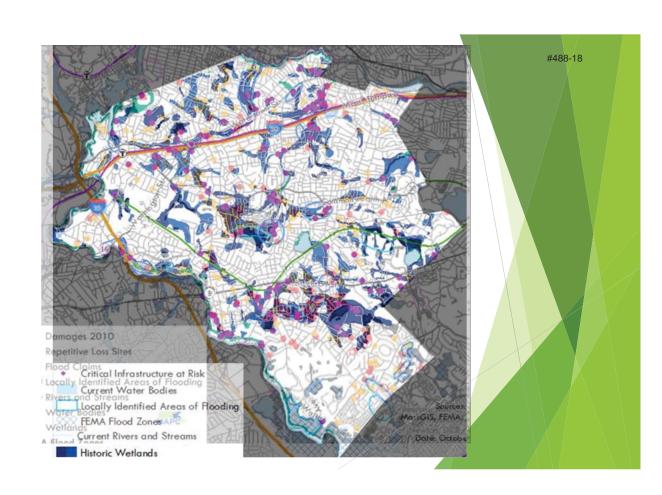


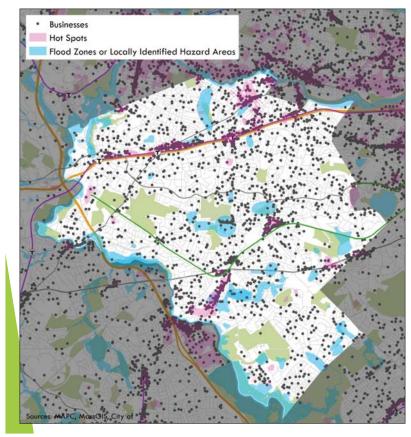
#### Past development influences climate change impacts - flooding

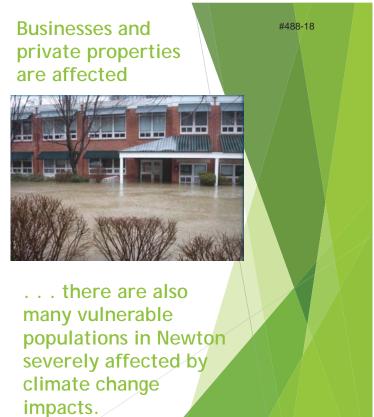
▶ Damaging flooding often occurs where wetlands were altered











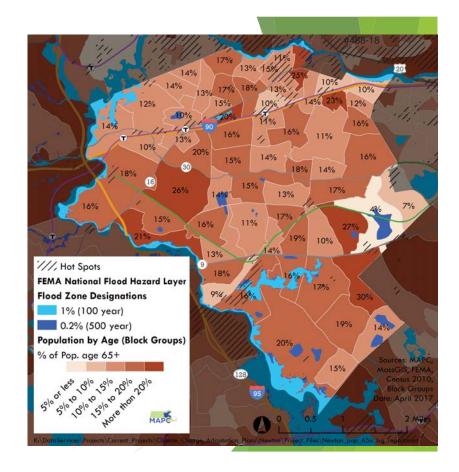
### Vulnerable populations

- Seniors
- Young children
- ► Limited-English speakers
- ▶ People of color
- ▶ Low-income residents



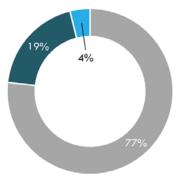
## Newton: Aging and Isolated people

- Newton 2010
  - ▶ 15% of residents are over 65
  - Seniors are fastest growing population sector
  - More than 50% of seniors live alone
  - Seniors are more at risk in storms/extreme climate events due to lack of transit options and limited lines of communication



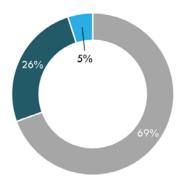
#### Newton: Limited-English speakers

Language spoken at home and limited English speaking households in Newton Census 2000




- = English speaking households
- Households speaking another language

Language spoken at home and limited English speaking households in Newton ACS 2011-2015

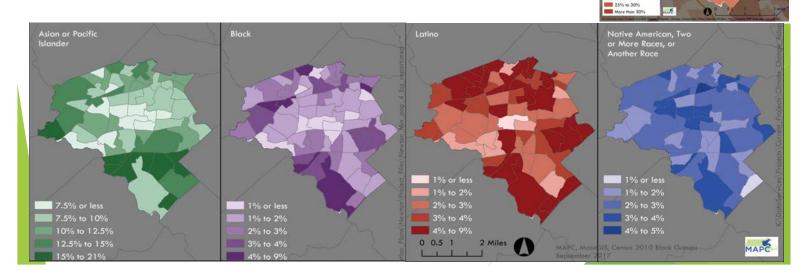


- = English speaking households
- Households speaking another language



## Newton: Many Ethnicities and Cultures

- ▶ 2000 People of color = 14% of total population
- ▶ 2010 People of color = 20% of total population



### Newton:

#### A wide range of household incomes

▶ Newton (2010)

Median household income \$112,230

► Federal poverty level \$24,257

► Households below federal poverty 6%

► Households below \$112,230 50%




#### **Draft Assessment - Threats and Vulnerabilities**

- Heat
- ▶ Flooding
- Vulnerable populations
- Vulnerable infrastructure



### Draft Action Plan - Building on Current Practices

- Existing Planning and Implementation Efforts
  - ► Capital Improvement Plan (CIP)
  - ► Comprehensive Emergency Management Plan (CEMP)
  - ► Hazard Mitigation Plan (HMP)
  - Stormwater Infrastructure Improvement Plan (SIIP)
  - Open Space and Recreation Plan (OSRP)
  - ▶ Street Tree Planting Plan (STPP)
  - ► Flood Ordinance
  - Zoning Ordinance
  - ► Complete Streets policy (that includes green infrastructure)
  - ► Engineering Department Stormwater Infiltration Policy
  - Stretch code for energy conservation and resilience to heat events
  - Protection of open space (flood buffers and cooling forces)
- Existing adaptation strategies
  - ▶ Creation of a stormwater utility with incentives for infiltration
  - Opening cooling centers during heat waves
  - ▶ Investing in stormwater analysis and improvements
  - ► Establishing strong emergency planning
  - Administering public health and wellness programs
  - Conducting senior outreach and support activities





- ► Aspects of climate change threats
- ► Vulnerable populations
- ▶ Vulnerable infrastructure
- Stakeholders
- Priority actions

# ?

#### More Opportunities for Input

- ▶ CCVA Public Workshop, Oct 29, 5:30-9:00, Barry Price Center
  - ▶ Please RSVP to ClimatePlanning@NewtonMA.gov
- ► Email thoughts to ClimatePlanning@NewtonMA.gov

